ETSI GS MEC 013 V3.2.1 (2024-11)



Multi-access Edge Computing (MEC); Location API

Disclaimer

The present document has been produced and approved by the Multi-access Edge Computing (MEC) ETSI Industry Specification Group (ISG) and represents the views of those members who participated in this ISG.

It does not necessarily represent the views of the entire ETSI membership.

Reference RGS/MEC-0013v321LocationApi Keywords API, location, MEC, service

ETSI

650 Route des Lucioles F-06921 Sophia Antipolis Cedex - FRANCE

Tel.: +33 4 92 94 42 00 Fax: +33 4 93 65 47 16

Siret N° 348 623 562 00017 - APE 7112B Association à but non lucratif enregistrée à la Sous-Préfecture de Grasse (06) N° w061004871

Important notice

The present document can be downloaded from the ETSI Search & Browse Standards application.

The present document may be made available in electronic versions and/or in print. The content of any electronic and/or print versions of the present document shall not be modified without the prior written authorization of ETSI. In case of any existing or perceived difference in contents between such versions and/or in print, the prevailing version of an ETSI deliverable is the one made publicly available in PDF format on ETSI deliver repository.

Users should be aware that the present document may be revised or have its status changed, this information is available in the Milestones listing.

If you find errors in the present document, please send your comments to the relevant service listed under <u>Committee Support Staff</u>.

If you find a security vulnerability in the present document, please report it through our Coordinated Vulnerability Disclosure (CVD) program.

Notice of disclaimer & limitation of liability

The information provided in the present deliverable is directed solely to professionals who have the appropriate degree of experience to understand and interpret its content in accordance with generally accepted engineering or other professional standard and applicable regulations.

No recommendation as to products and services or vendors is made or should be implied.

No representation or warranty is made that this deliverable is technically accurate or sufficient or conforms to any law and/or governmental rule and/or regulation and further, no representation or warranty is made of merchantability or fitness for any particular purpose or against infringement of intellectual property rights.

In no event shall ETSI be held liable for loss of profits or any other incidental or consequential damages.

Any software contained in this deliverable is provided "AS IS" with no warranties, express or implied, including but not limited to, the warranties of merchantability, fitness for a particular purpose and non-infringement of intellectual property rights and ETSI shall not be held liable in any event for any damages whatsoever (including, without limitation, damages for loss of profits, business interruption, loss of information, or any other pecuniary loss) arising out of or related to the use of or inability to use the software.

Copyright Notification

No part may be reproduced or utilized in any form or by any means, electronic or mechanical, including photocopying and microfilm except as authorized by written permission of ETSI.

The content of the PDF version shall not be modified without the written authorization of ETSI.

The copyright and the foregoing restriction extend to reproduction in all media.

© ETSI 2024. All rights reserved.

Contents

Intelle	ectual Property Rights	8
Forew	word	8
Moda	al verbs terminology	8
1	Scope	9
2	References	9
2.1	Normative references	
2.2	Informative references	
3	Definition of terms, symbols and abbreviations	10
3.1	Terms	
3.2	Symbols	10
3.3	Abbreviations	10
4	Overview	11
5	Description of the service (informative)	11
5.1	Introduction	11
5.2	Relation with OMA	12
5.2.1	Void	
5.2.2	Void	12
5.2.3	General	12
5.3	Sequence diagrams	
5.3.1	Introduction	
5.3.2	UE Location Lookup	
5.3.3	Void	
5.3.4	UE Location Subscribe	
5.3.5	Zone Location Event Subscribe	
5.3.5A		
5.3.6	Subscribe Cancellation	
5.3.6A	1	
5.3.7	Access Point List Lookup	
5.3.8	Void	
5.3.9 5.2.10	UE Distance Lookup	
5.3.10		
5.3.11		
6	Data Model	
6.1	Introduction	
6.2	Resource data types	
6.2.1	Zonal presence data types	
6.2.1A 6.2.2	71	
6.2.3	Type: UserInfo	
6.2.4	Type: MapInfo	
6.2.5	Type: UserList	
6.3	Subscription data types	
6.3.1	Void	
6.3.2	Void	
6.3.3	Type: NotificationSubscriptionList	
6.3.4	Type: UserLocationEventSubscription	
6.3.5	Type: UserLocationPeriodicSubscription	
6.3.6	Type: ZoneLocationEventSubscription	
6.3.7	Type: ZoneStatusSubscription	
6.3.8	Type: UserAreaSubscription	
6.3.9	Type: UserDistanceSubscription	
6.4	Notifications data types	
6.4.1	Void	

6.4.2	Void	
6.4.3	Type: TestNotification	26
6.4.4	Type: UserLocationEventNotification	
6.4.5	Type: UserLocationPeriodicNotification	27
6.4.6	Type: ZoneLocationEventNotification	27
6.4.7	Type: ZoneStatusNotification	
6.4.8	Type: UserAreaNotification	
6.4.9	Type: UserDistanceNotification	
6.5	Referenced structured data types	29
6.5.1	Introduction	
6.5.2	Type: TimeStamp	29
6.5.3	Type: LocationInfo	29
6.5.4	Type: WebsockNotifConfig	30
6.5.5	Type: UserEventPara	30
6.5.6	Type: ReportingCtrl	31
6.5.7	Type: AreaInfo	31
6.5.8	Type: Point	31
6.6	Mapping of Identifiers	
6.6.1	accessPointId	32
6.6.2	userId	
6.7	Referenced simple data types and enumerations	32
6.7.1	Introduction	
6.7.2	Type: LinkType	32
6.7.3	Enumeration: LocationEventType	32
6.7.4	Enumeration: NotificationResult	32
6.7.5	Enumeration: ConnectionType	33
7 A	API definition	33
7.1	Introduction	
7.1	Global definitions and resource structure	
7.3	Void	
7.3 7.4	Resource: users	
7. 4 7.4.1	Description	
7.4.2	Resource definition	
7.4.3	Resource methods	
7.4.3.1	GET	
7.4.3.2	PUT	
7.4.3.3	PATCH	
7.4.3.4	POST	
7.4.3.5	DELETE	
7.5	Resource: user subscriptions	
7.5.1	Description	
7.5.2	Resource definition	
7.5.3	Resource methods	
7.5.3.1	GET	
7.5.3.2	PUT	
7.5.3.3	PATCH	
7.5.3.4	POST	
7.5.3.5	DELETE	
7.6	Resource: individual user_subscription	
7.6.1	Description	
7.6.2	Resource definition	
7.6.3	Resource methods	
7.6.3.1	GET	
7.6.3.2	PUT	
7.6.3.3	PATCH	
7.6.3.4	POST	
7.6.3.5	DELETE	
7.0.3.3 7.7	Resource: zones	
7.7.1	Description	
7.7.2	Resource definition	
7.7.3	Resource methods	

7.7.3.1	GET	
7.7.3.2	PUT	
7.7.3.3	PATCH	45
7.7.3.4	POST	45
7.7.3.5	DELETE	45
7.8	Resource: individual zone	46
7.8.1	Description	46
7.8.2	Resource definition	
7.8.3	Resource methods	
7.8.3.1	GET	
7.8.3.2	PUT	
7.8.3.3	PATCH	
7.8.3.4	POST	
7.8.3.5	DELETE	
7.0.3.3 7.9	Resource: accessPoints	
7.9.1	Description	
7.9.1 7.9.2	Resource definition	
7.9.2	Resource methods	
7.9.3 7.9.3.1	GET	
7.9.3.1 7.9.3.2	PUT	
7.9.3.3	PATCH	
7.9.3.4	POST	
7.9.3.5	DELETE	
7.10	Resource: individual accessPoint	
7.10.1	Description	
7.10.2	Resource definition	
7.10.3	Resource methods	
7.10.3.1	GET	
7.10.3.2	PUT	
7.10.3.3	PATCH	
7.10.3.4	POST	
7.10.3.5	DELETE	
7.11	Resource: zone_subscriptions	
7.11.1	Description	
7.11.2	Resource definition	
7.11.3	Resource methods	
7.11.3.1	GET	
7.11.3.2	PUT	
7.11.3.3	PATCH	
7.11.3.4	POST	
7.11.3.5	DELETE	
7.12	Resource: individual zone_subscription	
7.12.1	Description	54
7.12.2	Resource definition	
7.12.3	Resource methods	54
7.12.3.1	GET	54
7.12.3.2	PUT	55
7.12.3.3	PATCH	56
7.12.3.4	POST	56
7.12.3.5	DELETE	57
7.13	Resource: distance	
7.13.1	Description	
7.13.2	Resource definition	
7.13.3	Resource methods	
7.13.3.1	GET	
7.13.3.2	PUT	
7.13.3.3	PATCH	
7.13.3.4	POST	
7.13.3.5	DELETE	
7.14	Resource: distance_subscriptions	
7.14.1	Description	
7.14.1	Pescuroe definition	50

7112	December weatherde	50
7.14.3		
7.14.3		
7.14.3	-	
7.14.3		
7.14.3		
7.14.3		
7.15	Resource: individual distance_subscription	
7.15.1	r	
7.15.2		
7.15.3		
7.15.3	-	
7.15.3	-	
7.15.3		
7.15.3		
7.15.3		
7.16	Resource: area_subscriptions	
7.16.1	Description	
7.16.2	Resource definition	66
7.16.3		
7.16.3	.1 GET	66
7.16.3	.2 PUT	67
7.16.3		67
7.16.3	.4 POST	67
7.16.3	.5 DELETE	69
7.17	Resource: individual area_subscription	69
7.17.1	Description	69
7.17.2	Resource definition	69
7.17.3	Resource methods	69
7.17.3	.1 GET	69
7.17.3	.2 PUT	70
7.17.3	.3 PATCH	72
7.17.3	.4 POST	72
7.17.3	.5 DELETE	72
Anne	x A (informative): Complementary material for API utilization	74
Anno	x B (informative): Examples for the usage of Location API	75
Anne	Examples for the usage of Location AF1	/5
B.1	Examples for UE Location Lookup	75
B.1.1	Example: Retrieve UE location by the address of a user	
B.1.2	Example: Retrieve UE Location for the users in a zone	
B.2	Examples for UE Location Subscribe	
B.2.1	Example: create a UE Location event subscription	
B.2.2	Example: client notification about UE entering an area	
B.2.3	Example: create a UE Location periodic subscription.	
B.2.4	Example: client notification about UE location in a fixed interval	78
B.3	Examples for Zone List Lookup and Access Point List Lookup	79
B.3.1	Examples for Zone List Lookup and Access Fornt List Lookup Example: Retrieve zone list	
B.3.2	Example: Retrieve Access Point List	/9
B.4	Examples for Zone Location Event Subscribe and Zone Status Subscribe	80
B.4.1	Example: create a zone location subscription	
B.4.2	Example: client notification about UE entering the zone	
B.4.3	Example: create a zone status subscription	
B.4.4	Example: client notification about UE number reaching the threshold	
B.5	Examples for UE Distance Lookup	
B.5.1	Example: retrieve distance between two UEs	82
R 6	Examples for UE Distance Subscribe	01
B.6		
B.6.1 B.6.2	Example: client notification about all monitored devices within the specified distance	

B.7	Examples for UE Area Subscribe	84
	Example: Create a UE Area subscription	
B.7.2	1	
Histor	orv	

Intellectual Property Rights

Essential patents

IPRs essential or potentially essential to normative deliverables may have been declared to ETSI. The declarations pertaining to these essential IPRs, if any, are publicly available for ETSI members and non-members, and can be found in ETSI SR 000 314: "Intellectual Property Rights (IPRs); Essential, or potentially Essential, IPRs notified to ETSI in respect of ETSI standards", which is available from the ETSI Secretariat. Latest updates are available on the ETSI IPR online database.

Pursuant to the ETSI Directives including the ETSI IPR Policy, no investigation regarding the essentiality of IPRs, including IPR searches, has been carried out by ETSI. No guarantee can be given as to the existence of other IPRs not referenced in ETSI SR 000 314 (or the updates on the ETSI Web server) which are, or may be, or may become, essential to the present document.

Trademarks

The present document may include trademarks and/or tradenames which are asserted and/or registered by their owners. ETSI claims no ownership of these except for any which are indicated as being the property of ETSI, and conveys no right to use or reproduce any trademark and/or tradename. Mention of those trademarks in the present document does not constitute an endorsement by ETSI of products, services or organizations associated with those trademarks.

DECTTM, **PLUGTESTS**TM, **UMTS**TM and the ETSI logo are trademarks of ETSI registered for the benefit of its Members. **3GPP**TM, **LTE**TM and **5G**TM logo are trademarks of ETSI registered for the benefit of its Members and of the 3GPP Organizational Partners. **oneM2M**TM logo is a trademark of ETSI registered for the benefit of its Members and of the oneM2M Partners. **GSM**[®] and the GSM logo are trademarks registered and owned by the GSM Association.

Foreword

This Group Specification (GS) has been produced by ETSI Industry Specification Group (ISG) Multi-access Edge Computing (MEC).

Modal verbs terminology

In the present document "shall", "shall not", "should", "should not", "may", "need not", "will", "will not", "can" and "cannot" are to be interpreted as described in clause 3.2 of the <u>ETSI Drafting Rules</u> (Verbal forms for the expression of provisions).

"must" and "must not" are NOT allowed in ETSI deliverables except when used in direct citation.

1 Scope

The present document focuses on the MEC Location Service. It describes the related application policy information including authorization and access control, information flows, required information and service aggregation patterns. The present document specifies the necessary API with the data model and data format.

2 References

2.1 Normative references

References are either specific (identified by date of publication and/or edition number or version number) or non-specific. For specific references, only the cited version applies. For non-specific references, the latest version of the referenced document (including any amendments) applies.

Referenced documents which are not found to be publicly available in the expected location might be found at <u>ETSI docbox</u>.

NOTE: While any hyperlinks included in this clause were valid at the time of publication, ETSI cannot guarantee their long term validity.

The following referenced documents are necessary for the application of the present document.

[1]	Void.
[2]	ETSI GS MEC 002: "Multi-access Edge Computing (MEC); Use Cases and Requirements".
[3]	ETSI GS MEC 003: "Multi-access Edge Computing (MEC); Framework and Reference Architecture".
[4]	ETSI GS MEC 009: "Multi-access Edge Computing (MEC); General principles, patterns and common aspects of MEC Service APIs".
[5]	OMA-TS-REST-NetAPI-ZonalPresence-V1 0-20160308-C: "RESTful Network API for Zonal Presence".
[6]	OMA-TS-REST-NetAPI-TerminalLocation-V1 0 1-20151029-A: "RESTful Network API for Terminal Location".
[7]	OMA-TS-REST-NetAPI-ACR-V1_0-20151201-C: "RESTful Network API for Anonymous Customer Reference Management".
[8]	ETSI TS 129 171: "Digital cellular telecommunications system (Phase 2+) (GSM); Universal Mobile Telecommunications System (UMTS); LTE; Location Services (LCS); LCS Application Protocol (LCS-AP) between the Mobile Management Entity (MME) and Evolved Serving Mobile Location Centre (E-SMLC); SLs interface (3GPP TS 29.171)".
[9]	Void.
[10]	IETF RFC 5246: "The Transport Layer Security (TLS) Protocol Version 1.2".
[11]	<u>IETF RFC 6749</u> : "The Oauth 2.0 Authorization Framework".
[12]	<u>IETF RFC 6750</u> : "The Oauth 2.0 Authorization Framework: Bearer Token Usage".
[13]	National Geospatial-Intelligence Agency (NGA) Standardization Document: "Department of Defense, World Geodetic System 1984, Its Definition and Relationships with Local Geodetic Systems", NGA.STND.0036_1.0.0_WGS84, 2014-07-08, Version 1.0.0.
[14]	ETSI TS 123 032: "Digital cellular telecommunications system (Phase 2+) (GSM); Universal Mobile Telecommunications System (UMTS); Universal Geographical Area Description (GAD) (3GPP TS 23.032)".

- [15] <u>IETF RFC 6225</u>: "Dynamic Host Configuration Protocol Options for Coordinate-Based Location Configuration Information".
 [16] <u>IETF RFC 8446</u>: "The Transport Layer Security (TLS) Protocol Version 1.3".
- [17] ETSI TS 129 572: "5G System; Location Management Services; Stage 3 (3GPP TS 29.572)".

2.2 Informative references

References are either specific (identified by date of publication and/or edition number or version number) or non-specific. For specific references, only the cited version applies. For non-specific references, the latest version of the referenced document (including any amendments) applies.

NOTE: While any hyperlinks included in this clause were valid at the time of publication, ETSI cannot guarantee their long term validity.

The following referenced documents are not necessary for the application of the present document but they assist the user with regard to a particular subject area.

- [i.1] SCF 084.07.01: "Small cell zone services RESTful bindings".
- [i.2] SCF 152.07.01: "Small cell services API".
- [i.3] OpenAPITM Specification.
- [i.4] <u>ETSI GS MEC 001</u>: "Multi-access Edge Computing (MEC); Terminology".

3 Definition of terms, symbols and abbreviations

3.1 Terms

For the purposes of the present document, the terms given in ETSI GS MEC 001 [i.4] and the following apply:

Anonymous Customer Reference (ACR): Uniform Resource Identifier (URI) scheme describing an anonymous reference that can be mapped to a resource or user/user group

3.2 Symbols

Void.

3.3 Abbreviations

For the purposes of the present document, the abbreviations given in ETSI GS MEC 001 [i.4] and the following apply:

ACR Anonymous Customer Reference
API Application Programming Interface
E-SMLC Evolved Serving Mobile Location Centre

ID IDentifier
LS Location Service
OMA Open Mobile Alliance

REST REpresentational State Transfer

SCF Small Cell Forum UE User Equipment

URI Uniform Resource Identifier
URL Uniform Resource Locator
WGS World Geodetic System

4 Overview

The present document specifies the Location Service API to support the requirements defined for Multi-access Edge Computing in ETSI GS MEC 002 [2]. The Location Service (LS) defined in the present document leverages the Zonal Presence service described in SCF 084.07.01 [i.1] and in SCF 152.07.01 [i.2]. The present document references some data types defined in the Open Mobile Alliance (OMA) specifications "RESTful Network API for Zonal Presence" [5] and "RESTful Network API for Terminal Location" [6].

In addition, the present document contains application instructions on how the Anonymous Customer Reference (ACR) defined in [7] can be applied to fulfil the ETSI MEC requirement [Location-04] on addressing user categories defined in ETSI GS MEC 002 [2], and application instructions on how the 3GPP Cell Identifiers defined in ETSI TS 129 171 [8] can be mapped to the Access Point identifier of the OMA API [5].

The causes of the dramatic change from V2 to V3 are as follows:

- To support the Websocket feature, several new data types and resources need to be defined instead of being referenced from the OMA specifications, e.g. UserLocationEventSubscription, UserLocationPeriodicSubscription, etc.
- 2) Civic address and relative location are added to enhance the location services.
- 3) For better understanding, some modifications are implemented, including the combination of some similar procedures and deletion of redundant procedures.

5 Description of the service (informative)

5.1 Introduction

Location Service is a service to provide the location related information to the MEC platform or authorized applications. With location related information, the MEC platform or applications perform the active device location tracking, location-based service recommendation, etc., see ETSI GS MEC 002 [2]. The Location Service is registered and discovered over the Mp1 reference point defined in ETSI GS MEC 003 [3].

The Location Service supports the location retrieval mechanism, i.e. the location is reported only once for each location information request.

The Location Service supports the location subscribe mechanism, i.e. the location is able to be reported multiple times for each location request, periodically or based on specific events, such as location change.

The Location Service supports the anonymous location report, i.e. without the related UE ID information, e.g. for the statistics collection.

The Location Service supports the following location information:

- the location information of specific UEs currently served by the radio node(s) associated with the MEC host;
- the location information of all UEs currently served by the radio node(s) associated with the MEC host;
- the distance between specified UEs currently served by the radio node(s) associated with the MEC host;
- the distance between a specified location and a UE currently served by the radio node(s) associated with the MEC host;
- the location information of a certain category of UEs currently served by the radio node(s) associated with the MEC host;
- a list of UEs in a particular location area;
- the specific UEs which move in or out of a particular location area;
- information about the location of all radio nodes currently associated with the MEC host;

• subscriptions to location information are also offered, including periodic location information updates, updates on changes in distance and location updates relating to UEs in a particular location area.

The Location Service supports both geolocation, such as a geographical coordinates, and logical location, such as a Cell ID.

5.2 Relation with OMA

- 5.2.1 Void
- 5.2.2 Void

5.2.3 General

The Location Service before version 3.1.1 references the APIs and the data types defined in [5] and [6] with slight modifications on the URI of the service. Beginning with version 3.1.1, the LS defines its data types and APIs in support of other location information (e.g. civic address, relative location) and the Websocket feature of the subscription. However, the present document still references some data types to avoid duplicate work. See clause 6.2.1 and clause 6.2.1A for detailed information.

5.3 Sequence diagrams

5.3.1 Introduction

Clauses 5.3.2 to 5.3.11 describe how the Service Consumers interact with the Location Service over LS API to obtain location information of a UE, a group of UEs or the radio nodes currently associated with the MEC host. The sequence diagrams that are relevant for the Location Service are presented.

The Service Consumers communicate with the Location Service over the LS API. Both the MEC application and MEC platform can be Service Consumers. Location information can be provided by both MEC platform and MEC application.

The Location Service API supports both queries and subscriptions (pub/sub mechanism) that can be used over RESTful API as per the mechanism in OMA APIs [5] and [6].

5.3.2 UE Location Lookup

The UE Location Lookup is the procedure for applications acquiring the current location information of a specific UE or a group of UEs.

The UE Location Lookup procedure is illustrated in figure 5.3.2-1.

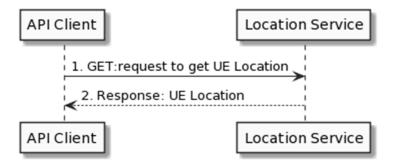


Figure 5.3.2-1: Flow of UE Location Lookup

- The MEC application looks up UE location by sending a request to the resource representing the UE location, which includes location area information. The request may optionally include one or more query parameters specifying the sub-region of interest, the Access Point identifier and requirements on reporting timeliness and accuracy.
- 2) The Location Service returns a response with a message body including the UE location of the UE(s) according to the query parameters, if the UE location lookup is accepted.

5.3.3 Void

5.3.4 UE Location Subscribe

The UE Location Subscribe is the procedure for applications to request to receive notifications about some events happened, e.g. location information changes of a specific UE or a group of UEs or timer expiration, which for instance may help the applications to regularly track the UE(s) location. In this procedure, the Location Service will continue to report the subscribed information until the subscription is cancelled, or an optional specified time limit.

The UE Location Subscribe procedure is illustrated in figure 5.3.4-1.

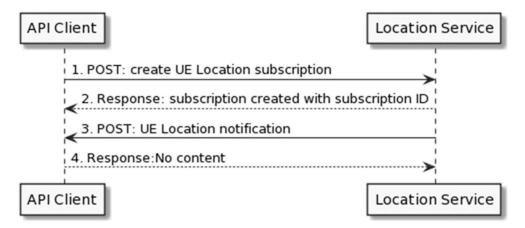


Figure 5.3.4-1: Flow of UE Location Subscribe

- 1) The MEC application subscribes to UE location notification by requesting the creation of a resource containing the subscription details, which includes UE(s) identifier, e.g. UE IP address, and a callbackURL for receiving the UE location.
- 2) The Location Service returns a response with resource URI containing the subscriptionId.
- 3) The Location Service reports the up-to-data subscribed information to the MEC application by sending a message with the message body containing the UE Location notification to the callbackURL, which includes location information.
- 4) The MEC application returns a response with the code 204.

5.3.5 Zone Location Event Subscribe

The Zone Location Event Subscribe is the procedure for API clients to receive notifications of UE location events related with a zone, e.g. UE entering the zone, UE leaving the zone. In this procedure, the Location Service will continue to report the subscribed information until the subscription is cancelled.

The Zone Location Event Subscribe procedure is illustrated in figure 5.3.5-1.

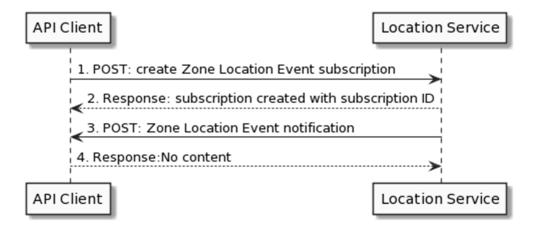


Figure 5.3.5-1: Flow of Zone Location Event Subscribe

- The API Client (e.g. MEC application) subscribes to the Zone Location Event notification for a zone by requesting the creation of a resource containing all subscription details, which includes zone Id and a callbackURL for receiving the notifications.
- 2) The Location Service returns a response with resource URI containing the subscriptionId.
- 3) The Location Service reports the subscribed information to the API Client by sending a message with the request body containing the UE location event related with the zone to the callbackURL.
- 4) The API Client returns a response with the code 204.

5.3.5A Zone Status Subscribe

The Zone Status Subscribe is the procedure for applications to receive notifications of the number of UEs reaching threshold or the status of access point changing. In this procedure, the Location Service will continue to report the subscribed information until the subscription is cancelled.

The Zone Status Subscribe procedure is illustrated in figure 5.3.5A-1.

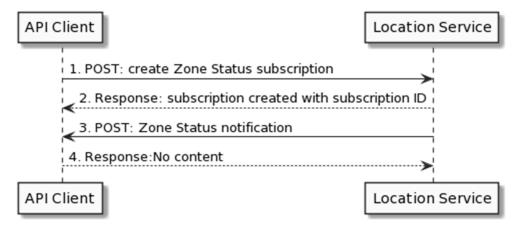


Figure 5.3.5A-1: Flow of Zone Status Subscribe

- 1) The API Client (e.g. MEC application) subscribes to the Zone Status notification for a particular area by requesting the creation of a resource containing all subscription details, which includes zone Id and a callbackURL for receiving the notifications.
- 2) The Location Service returns a response with resource URI containing the subscriptionId.
- 3) The Location Service reports the subscribed information to the API Client by sending a message with the request body containing the zone status notification to the callbackURL.

4) The API Client returns a response with the code 204.

5.3.6 Subscribe Cancellation

The Subscribe Cancellation is the procedure for applications to cancel the subscription, with which the Location Service stop reporting the subscribed information to the application.

The Subscribe Cancellation procedure is illustrated in figure 5.3.6-1.




Figure 5.3.6-1: Flow of Location Subscribe Cancellation

- 1) The MEC application unsubscribes to notifications by sending a request to delete the resource URI containing the subscriptionId.
- 2) The Location Service returns a successful response if the subscription cancellation is accepted.

5.3.6A Zone List Lookup

The Zone List Lookup procedure enables an API client to make an enquiry about all the zones currently associated with the MEC host. The Zone List Lookup procedure is illustrated in figure 5.3.6A-1.



Figure 5.3.6A-1: Zone List Lookup

- 1) The API Client (e.g. MEC application) makes an enquiry about the zones currently associated with the MEC host by sending a request to the resource representing zones information.
- 2) The Location Service returns a response with message body including the list of zones currently associated with the MEC host.

5.3.7 Access Point List Lookup

The Access Point List Lookup procedure enables an API client to make an information enquiry about the access points currently associated with the MEC host. The Access Point List Lookup procedure is illustrated in figure 5.3.7-1.

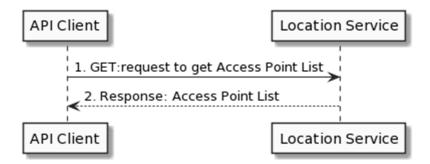


Figure 5.3.7-1: Access Point List Lookup

- 1) The API Client (e.g. MEC application) makes an enquiry about the access points currently associated with the MEC host by sending a request to the resource representing access point information, e.g. E-CGI as per ETSI TS 129 171 [8].
- 2) The Location Service returns a response with message body including the list of access points currently associated with the MEC host and the information of each access point.

5.3.8 Void

5.3.9 UE Distance Lookup

The UE Distance Lookup is the procedure for applications acquiring the current distance of a specific UE to a geographical location, or another UE.

The UE Distance Lookup procedure is illustrated in figure 5.3.9-1.

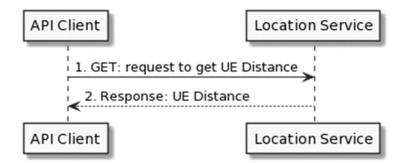


Figure 5.3.9-1: Flow of UE Distance Lookup

- 1) The MEC application looks up an UE distance by sending a request to the resource representing the UE distance, which includes the two UE identities, e.g. UE IP address, or a single UE identifier plus the coordinates of the location to measure from.
- 2) The Location Service returns a response with a message body including the distance information if the UE location lookup is accepted.

5.3.10 UE Distance Subscribe

The UE Distance Subscribe is the procedure for applications acquiring up-to-data distance of a specific UE to a geographical location, or another UE. In this procedure, the Location Service will continue to report the subscribed information until the subscription is cancelled.

The UE Distance Subscribe procedure is illustrated in figure 5.3.10-1.

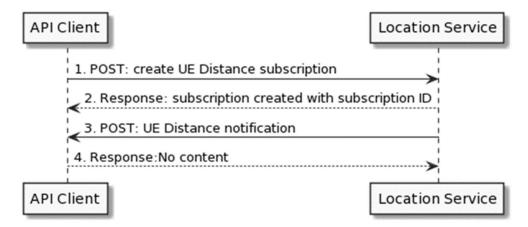


Figure 5.3.10-1: Flow of UE Distance Subscribe

- The MEC application subscribes to UE distance notification by requesting the creation of a resource containing the subscription details, with a callbackURL for receiving the UE distance. It also includes the UE identities, e.g. UE IP address, between which to calculate the distances, the required accuracy and the minimum interval between notifications.
- 2) The Location Service returns a response with resource URI containing the subscriptionId.
- 3) The Location Service reports the up-to-data subscribed information to the MEC application by sending a message with the message body containing the UE Distance notification to the callbackURL, which includes distance information.
- 4) The MEC application returns a response with the code 204.

5.3.11 UE Area Subscribe

The UE Area Subscribe is the procedure for applications acquiring UE movement notifications in relation to a geographic area. In this procedure, the Location Service will continue to report the subscribed information until the subscription is cancelled.

The UE Area Subscribe procedure is illustrated in figure 5.3.11-1.

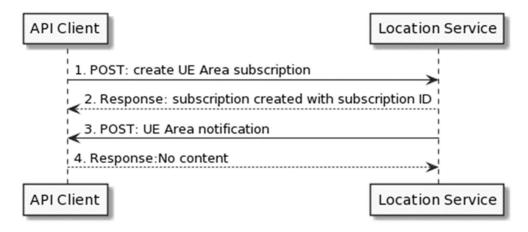


Figure 5.3.11-1: Flow of UE Area Subscribe

- 1) The MEC application subscribes to UE Area notifications by requesting the creation of a resource containing the subscription details, which includes the UE identities, e.g. UE IP address, and a callbackURL for receiving the UE Area notification. Also included is the area definition, the required accuracy, the minimum interval between notifications and whether notifications should be generated on entering, or leaving the area, or both.
- 2) The Location Service returns a response with resource URI containing the subscriptionId.

- 3) The Location Service reports the up-to-data subscribed information to the MEC application by sending a message with the message body containing the UE Area notification to the callbackURL, which includes area information.
- 4) The MEC application returns a response with the code 204.

6 Data Model

6.1 Introduction

Data types from the APIs defined in [5] and [6] are reused. The following application instructions describe the mapping between the terminology used in the OMA specifications and the terminologies used in ETSI MEC and ETSI TS 129 171 [8].

The elements specified in OMA APIs' data models in [5] and [6] shall be represented as a JSON object. Moreover, the elements therein with upperbound cardinality greater than 1, e.g. "0.. N", "1.. N", etc., shall be represented as a JSON array.

6.2 Resource data types

6.2.1 Zonal presence data types

The data structures to be used in resource representations for the Location Service API consist in the following data types defined in [5], clause 5:

- ZoneList
 - A type containing list of zones' information;
- ZoneInfo
 - A type containing zone information;
- AccessPointList
 - A type containing list of access points' information;
- AccessPointInfo
 - A type containing access point information; the element ConnectionType is redefined in clause 6.7.5.

6.2.1A Terminal location data types

In addition, further data types as defined in [6], clause 5, are offered:

- TerminalLocation
 - A type containing device address, retrieval status and location information;
- TerminalDistance
 - A type containing information about the distance from a terminal to a location or between two terminals.

6.2.2 Type: UserInfo

This type represents the information related to a user attached to an access point associated to the MEC host, such access point is in scope of the Location Service instance.

The UserInfo data type extends the UserInfo data type defined in [5], and its elements shall follow the notations provided in table 6.2.2-1.

Table 6.2.2-1: Definition of type UserInfo

Attribute name	Data type	Cardinality	Description
address	AnyURI	1	Address of user (e.g. 'sip' URI, 'tel' URI, 'acr' URI) currently on the access point, see note 1.
AccessPointId	String	1	The identity of the access point the user is currently on, see note 1.
zoneld	String	1	The identity of the zone the user is currently within, see note 1.
resourceURL	AnyURI	01	Self-referring URL, see note 1. This shall be only included in the procedure of UE Location Lookup.
timeStamp	TimeStamp	1	Date and time that location was collected.
locationInfo	LocationInfo	01	The geographical coordinates where the user is.
civicInfo	CivicAddress	01	Contextual information of a user location (e.g. aisle, floor, room number, etc.). See note 3.
ancillaryInfo	String	01	Reserved for future use.
relativeLocationInfo	RelativeLocationInfo	01	The relative location in a reference system.

NOTE 1: As specified in [5], clause 5.2.2.7.

NOTE 2: Void.

NOTE 3: As specified in [17], clause 6.1.6.2.14.

The address sub-element supports the representation of the UE's IP address, as specified in clause 6.6.2.

6.2.3 Type: RelativeLocationInfo

This type represents the relative location in a reference system that is a Cartesian coordinate system and described by a map.

Table 6.2.3-1: Definition of type RelativeLocationInfo

Attribute name	Data type	Cardinality	Description
mapInfo	MapInfo	1	Indicates a map corresponding to a location area.
X	Float 1		Indicates the value (in the unit of meters) on x-axis of the relative location in the Cartesian system.
			Positive value represents easting from origin.
Υ	Float	1	Indicates the value (in the unit of meters) on y-axis of the relative location in the Cartesian system.
Z	Float C		Positive value represents northing from origin. Indicates the value (in the unit of meters) on z-axis of the relative location in the Cartesian system for a 3D-Point. Positive value represents height above origin.

6.2.4 Type: MapInfo

This type represents a map that may incorporates an origin. For the sake of security, the location of map origin could be configured to the service consumer instead of being transported explicitly. The ancillaryMapInfo may help the service consumer do coordinates conversion, e.g. converting Cartesian coordinate to Universal Transverse Mercator (UTM) coordinate.

Table 6.2.4-1: Definition of type MapInfo

Attribute name	Data type	Cardinality	Description
mapld	String	1	Indicates the ID of the map.
origin	Structure(inlined)	01	Indicates the location of the map origin in the local Cartesian coordinate system.
>latitude	Float	1	Location latitude, expressed in the range -90° to +90°.
>longitude	Float	1	Location longitude, expressed in the range -180° to +180°.
>altitude	Float 01 Location altitude re surface.		Location altitude relative to the WGS84 ellipsoid surface.
ancillaryMapInfo	Not specified	01	Ancillary map information may be used to convert coordinates between different coordinate systems.

6.2.5 Type: UserList

This type represents a list of UserInfo.

Table 6.2.5-1: Definition of type UserList

Attribute name	Data type	Cardinality	Description
user	Array(UserInfo)	0N	Collection of the user location information list.
resourceURL	Uri		Self referring URL. This shall be only included in the procedure of UE Location Lookup.

6.3 Subscription data types

6.3.1 Void

6.3.2 Void

6.3.3 Type: NotificationSubscriptionList

This type contains a list of subscriptions.

Table 6.3.3-1: Definition of type NotificationSubscriptionList

Attribute name	Data type	Cardinality	Description
subscription	Structure (inlined)	0N	
>href	Uri	1	The URI referring to the subscription.
>subscriptionType	String	1	Type of the subscription. The string shall be set according to the "subscriptionType" attribute of the associated subscription data type defined in clauses 6.3.4, 6.3.5, 6.3.6, 6.3.7, 6.3.8 and 6.3.9: "UserLocationEventSubscription" "UserLocationPeriodicSubscription" "ZoneLocationEventSubscription" "ZoneStatusSubscription" "UserAreaSubscription" "UserDistanceSubscription"
resourceURL	LinkType	1	Self-referring URL.
NOTE 1: Void.			
NOTE 2: Void.			

6.3.4 Type: UserLocationEventSubscription

This type represents a subscription to the notifications from location server about events related with user location.

The attributes of the UserLocationEventSubscription shall follow the indications provided in table 6.3.4-1.

Table 6.3.4-1: Definition of type UserLocationEventSubscription

Attribute name	Data type	Cardinality	Description
subscriptionType	String	1	Shall be set to "UserLocationEventSubscription".
clientCorrelator	String	01	A correlator that the client can use to tag this particular resource representation during a request to create a resource on the server. See note 2.
callbackReference	Uri	01	URI exposed by the client on which to receive notifications via HTTP. See note 1.
requestTestNotification	Boolean	01	Set to TRUE by the service consumer to request a test notification via HTTP on the callbackReference URI, as specified in ETSI GS MEC 009 [4], clause 6.12a.
websockNotifConfig	WebsockNotifConfig	01	Provides details to negotiate and signal the use of a Websocket connection between the location server and the service consumer for notifications. See note 1.
_links	Structure (inlined)	01	Hyperlink related to the resource. This shall be only included in the HTTP responses and in HTTP PUT requests.
>self	LinkType	1	Self-referring URI. The URI shall be unique within the UE Location Subscribe as it acts as an ID for the subscription.
address	Uri	1	Address of user (e.g. 'sip' URI, 'tel' URI, 'acr' URI) to monitor.
userEventPara	UserEventPara	01	Requirements for user event reporting.
IocationEventCriteria	Array(LocationEvent Type)	0N	List of user event values to generate notifications for (these apply to address specified).
expiryDeadline	TimeStamp	01	The expiration time of the subscription determined by the UE Location Subscribe Service.

NOTE 1: At least one of callbackReference and websockNotifConfig shall be provided by the service consumer. If both are provided, it is up to location server to select an alternative and return only that alternative in the response, as specified in ETSI GS MEC 009 [4], clause 6.12a.

6.3.5 Type: UserLocationPeriodicSubscription

This type represents a subscription to the notifications from location server about events triggered by timer expiration.

The attributes of the UserLocationPeriodicSubscription shall follow the indications provided in table 6.3.5-1.

Table 6.3.5-1: Definition of type UserLocationPeriodicSubscription

Attribute name	Data type	Cardinality	Description
subscriptionType	String	1	Shall be set to "UserLocationPeriodicSubscription".
clientCorrelator	String	01	A correlator that the client can use to tag this particular
			resource representation during a request to create a
			resource on the server. See note 2.
callbackReference	Uri	01	URI exposed by the client on which to receive
			notifications via HTTP. See note 1.
requestTestNotification	Boolean	01	Set to TRUE by the service consumer to request a test
			notification via HTTP on the callbackReference URI, as
			specified in ETSI GS MEC 009 [4], clause 6.12a.
websockNotifConfig	WebsockNotifConfig	01	Provides details to negotiate and signal the use of a
_			Websocket connection between the location server and
			the service consumer for notifications. See note 1.

NOTE 2: This allows the client to recover from communication failures during resource creation and therefore avoids duplicate subscription creation in such situations. In case the element is present, the server shall not alter its value, and shall provide it as part of the representation of this resource. In case the element is not present, the server shall not generate it.

Attribute name	Data type	Cardinality	Description
_links	Structure (inlined)	01	Hyperlink related to the resource. This shall be only
			included in the HTTP responses and in HTTP PUT
			requests.
>self	LinkType	1	Self-referring URI. The URI shall be unique within the
			UE Location Subscribe as it acts as an ID for the
			subscription.
address	Uri	1	Address of user (e.g. 'sip' URI, 'tel' URI, 'acr' URI) to
			monitor.
periodicEventInfo	PeriodicEventInfo	1	Information for periodic event reporting. See note 3.
expiryDeadline	TimeStamp	01	The expiration time of the subscription determined by
			the UE Location Subscribe Service.

- NOTE 1: At least one of callbackReference and websockNotifConfig shall be provided by the service consumer. If both are provided, it is up to location server to select an alternative and return only that alternative in the response, as specified in ETSI GS MEC 009 [4], clause 6.12a.
- NOTE 2: This allows the client to recover from communication failures during resource creation and therefore avoids duplicate subscription creation in such situations. In case the element is present, the server shall not alter its value, and shall provide it as part of the representation of this resource. In case the element is not present, the server shall not generate it.
- NOTE 3: As specified in [17], clause 6.1.6.2.24.

6.3.6 Type: ZoneLocationEventSubscription

This type represents a subscription to the notifications from location server about user location events happened in the zone.

The attributes of the ZoneLocationEventSubscription shall follow the indications provided in table 6.3.6-1.

Table 6.3.6-1: Definition of type ZoneLocationEventSubscription

Attribute name	Data type	Cardinality	Description
subscriptionType	String	1	Shall be set to "ZoneLocationEventSubscription".
clientCorrelator	String	01	A correlator that the client can use to tag this
			particular resource representation during a
			request to create a resource on the server. See
			note 2.
callbackReference	Uri	01	URI exposed by the client on which to receive
			notifications via HTTP. See note 1.
requestTestNotification	Boolean	01	Set to TRUE by the service consumer to request
			a test notification via HTTP on the
			callbackReference URI, as specified in ETSI
			GS MEC 009 [4], clause 6.12a.
websockNotifConfig	WebsockNotifConfig	01	Provides details to negotiate and signal the use
			of a Websocket connection between the location
			server and the service consumer for notifications.
			See note 1.
_links	Structure (inlined)	01	Hyperlink related to the resource. This shall be
			only included in the HTTP responses and in
			HTTP PUT requests.
>self	LinkType	1	Self-referring URI. The URI shall be unique within
			the UE Location Subscribe as it acts as an ID for
			the subscription.
zoneld	String	1	Identifier of zone (e.g. zone001) to monitor.
addressList	Array(Uri)	0N	List of the users to be monitored. If not present,
			all the users need to be monitored.
IocationEventCriteria	Array(LocationEvent	0N	List of user event values to generate notifications
	Type)		for.
reportingCtrl	ReportingCtrl	01	Provides parameters that ctrl the reporting.
expiryDeadline	TimeStamp	01	The expiration time of the subscription
			determined by the Zone Location Event Service.

Attribute name	Attribute name Data type		Description			
NOTE 1: At least one of callbackReference and websockNotifConfig shall be provided by the service consumer. If						
both are provided, it is up to location server to select an alternative and return only that alternative in the						
response, as speci	response, as specified in ETSI GS MEC 009 [4], clause 6.12a.					

NOTE 2: This allows the client to recover from communication failures during resource creation and therefore avoids duplicate subscription creation in such situations. In case the element is present, the server shall not alter its value, and shall provide it as part of the representation of this resource. In case the element is not present, the server shall not generate it.

6.3.7 Type: ZoneStatusSubscription

This type represents a subscription to the notifications from location server about the number of users reaching the threshold or the status of access points changing.

The attributes of the ZoneStatusSubscription shall follow the indications provided in table 6.3.7-1.

Table 6.3.7-1: Definition of type ZoneStatusSubscription

Attribute name	Data type	Cardinality	Description
subscriptionType	String	1	Shall be set to "ZoneStatusSubscription".
clientCorrelator	String	01	A correlator that the client can use to tag this particular resource representation during a request to create a resource on the server. See note 2.
callbackReference	Uri	01	URI exposed by the client on which to receive notifications via HTTP. See note 1.
requestTestNotification	Boolean	01	Set to TRUE by the service consumer to request a test notification via HTTP on the callbackReference URI, as specified in ETSI GS MEC 009 [4], clause 6.12a.
websockNotifConfig	WebsockNotifConfig	01	Provides details to negotiate and signal the use of a Websocket connection between the location server and the service consumer for notifications. See note 1.
_links	Structure (inlined)	01	Hyperlink related to the resource. This shall be only included in the HTTP responses and in HTTP PUT requests.
>self	LinkType	1	Self-referring URI. The URI shall be unique within the UE Location Subscribe as it acts as an ID for the subscription.
zoneld	String	1	Identifier of zone (e.g. zone001) to monitor.
upperNumberOfUsersZoneThreshold	UnsignedInt	01	Threshold number of users in a zone which if crossed upward shall cause a notification.
lowerNumberOfUsersZoneThreshold	UnsignedInt	01	Threshold number of users in a zone which if crossed downward shall cause a notification.
upperNumberOfUsersAPThreshold	UnsignedInt	01	Threshold number of users in an access point which if crossed upward shall cause a notification.
IowerNumberOfUsersAPThreshold	UnsignedInt	01	Threshold number of users in an access point which if crossed downward shall cause a notification.
operationStatus	OperationStatus	0N	List of operation status values to generate notifications for (these apply to all access points within a zone). See note 3.
reportingCtrl	ReportingCtrl	01	Provides parameters that ctrl the reporting.
expiryDeadline	TimeStamp	01	The expiration time of the subscription determined by the Zone Status Service.

NOTE 1: At least one of callbackReference and websockNotifConfig shall be provided by the service consumer. If both are provided, it is up to location server to select an alternative and return only that alternative in the response, as specified in ETSI GS MEC 009 [4], clause 6.12a.

NOTE 2: This allows the client to recover from communication failures during resource creation and therefore avoids duplicate subscription creation in such situations. In case the element is present, the server shall not alter its value, and shall provide it as part of the representation of this resource. In case the element is not present, the server shall not generate it.

	Attribute name	Data type	Cardinality	Description
NOTE 3: As specified in [5], clause 5.2.3.2.				

6.3.8 Type: UserAreaSubscription

This type represents a subscription to the notifications from location server about user location events happened in the area.

The attributes of the UserAreaSubscription shall follow the indications provided in table 6.3.8-1.

Table 6.3.8-1: Definition of type UserAreaSubscription

Attribute name	Data type	Cardinality	Description
subscriptionType	String	1	Shall be set to "UserAreaSubscription".
clientCorrelator	String	01	A correlator that the client can use to tag this particular resource representation during a request to create a resource on the server. See note 2.
callbackReference	Uri	01	URI exposed by the client on which to receive notifications via HTTP. See note 1.
requestTestNotification	Boolean	01	Set to TRUE by the service consumer to request a test notification via HTTP on the callbackReference URI, as specified in ETSI GS MEC 009 [4], clause 6.12a.
websockNotifConfig	WebsockNotifConfig	01	Provides details to negotiate and signal the use of a Websocket connection between the location server and the service consumer for notifications. See note 1.
_links	Structure (inlined)	01	Hyperlink related to the resource. This shall be only included in the HTTP responses and in HTTP PUT requests.
>self	LinkType	1	Self-referring URI. The URI shall be unique within the UE Location Subscribe as it acts as an ID for the subscription.
areaDefine	AreaInfo	1	The parameters describing the area to subscribe.
addressList	Array(Uri)	1N	List of the users to be monitored.
trackingAccuracy	Float	1	Number of meters of acceptable error.
IocationEventCriteria	Array(LocationEvent Type)	0N	List of user event values to generate notifications for (these apply to address specified).
reportingCtrl	ReportingCtrl	01	Provides parameters that ctrl the reporting.
reportingLocationReq	boolean	01	This IE shall be set to true if a location estimate is required for each event report.
expiryDeadline	TimeStamp	01	The expiration time of the subscription determined by the UE Area Subscribe Service.

NOTE 1: At least one of callbackReference and websockNotifConfig shall be provided by the service consumer. If both are provided, it is up to location server to select an alternative and return only that alternative in the response, as specified in ETSI GS MEC 009 [4], clause 6.12a.

NOTE 2: This allows the client to recover from communication failures during resource creation and therefore avoids duplicate subscription creation in such situations. In case the element is present, the server shall not alter its value, and shall provide it as part of the representation of this resource. In case the element is not present, the server shall not generate it.

6.3.9 Type: UserDistanceSubscription

This type represents a subscription to the notifications from location server about changes in the geographical relationships between monitored users or between monitored users and reference users.

The attributes of the UserDistanceSubscription shall follow the indications provided in table 6.3.9-1.

Table 6.3.9-1: Definition of type UserDistanceSubscription

Attribute name	Data type	Cardinality	Description
subscriptionType	String	1	Shall be set to "UserDistanceSubscription".

Attribute name	Data type	Cardinality	Description
clientCorrelator	String	01	A correlator that the client can use to tag this particular resource representation during a request to create a resource on the server. See note 2.
callbackReference	Uri	01	URI exposed by the client on which to receive notifications via HTTP. See note 1.
requestTestNotification	Boolean	01	Set to TRUE by the service consumer to request a test notification via HTTP on the callbackReference URI, as specified in ETSI GS MEC 009 [4], clause 6.12a.
websockNotifConfig	WebsockNotifConfig	01	Provides details to negotiate and signal the use of a Websocket connection between the location server and the service consumer for notifications. See note 1.
_links	Structure (inlined)	01	Hyperlink related to the resource. This shall be only included in the HTTP responses and in HTTP PUT requests.
>self	LinkType	1	Self-referring URI. The URI shall be unique within the User Distance Subscribe as it acts as an ID for the subscription.
referenceAddress	Array (Uri)	0N	If specified, indicates address of each user that will be used as reference users from which the distances towards monitored users indicated in the Addresses will be monitored (e.g. 'sip' URI, 'tel' URI, 'acr' URI). Reference to a group could be provided here if supported by implementation.
monitoredAddress	Array (Uri)	1N	Contains addresses of users to monitor (e.g. 'sip' URI, 'tel' URI, 'acr' URI). Reference to a group could be provided here if supported by implementation. If the ReferenceAddress is specified, then the distance between each monitored user and reference user(s) will be monitored. If the ReferenceAddress is not present, then the distance between each pair of the monitored users will be monitored. Note that in that case there shall be at least two addresses specified here.
distance	Float	1	Distance between users that shall be monitored. The unit is meter.
trackingAccuracy	Float	1	Number of meters of acceptable error in tracking distance.
criteria	DistanceCriteria	1	Indicates whether the notification should occur when the geographical relationship between monitored and referenced users' changes. See note 3.
checkImmediate	Bool	1	Check location immediately after establishing notification.
reportingCtrl	ReportingCtrl	01	Provides parameters that ctrl the reporting.
expiryDeadline	TimeStamp	01	The expiration time of the subscription determined by the UE Distance Subscribe Service.
NOTE 4. At least one of	a allha ali Dafarana a anali i i	a baa alah latif Caraf	is shall be provided by the convice consumer If

NOTE 1: At least one of callbackReference and websockNotifConfig shall be provided by the service consumer. If both are provided, it is up to location server to select an alternative and return only that alternative in the response, as specified in ETSI GS MEC 009 [4], clause 6.12a.

NOTE 2: This allows the client to recover from communication failures during resource creation and therefore avoids

NOTE 2: This allows the client to recover from communication failures during resource creation and therefore avoids duplicate subscription creation in such situations. In case the element is present, the server shall not alter its value, and shall provide it as part of the representation of this resource. In case the element is not present, the server shall not generate it.

NOTE 3: As specified in [6], clause 5.2.3.2.

6.4 Notifications data types

6.4.1 Void

6.4.2 Void

6.4.3 Type: TestNotification

This type represents a test notification from a location server to determine if the Websocket method is to be utilized for the location server to issue notifications for a subscription, as defined in clause 6.12a of ETSI GS MEC 009 [4].

Table 6.4.3-1: Attributes of the TestNotification

Attribute name	Data type	Cardinality	Description
notificationType	String	1	Shall be set to "TestNotification".
_links	Structure (inlined)	1	Hyperlink related to the resource.
>subscription	LinkType	1	URI identifying the subscription for the test notification.

6.4.4 Type: UserLocationEventNotification

This type represents a notification from location server with regards to UE location event. The notification is sent by the location server to inform about the modification of UE location.

The attributes of the UserLocationEventNotification shall follow the indications provided in table 6.4.4-1.

Table 6.4.4-1: Attributes of the UserLocationEventNotification

Attribute name	Data type	Cardinality	Description
notificationType	String	1	Shall be set to "UserLocationEventNotification".
timeStamp	TimeStamp	01	Time stamp.
address	Uri	01	Address of user (e.g. 'sip' URI, 'tel' URI, 'acr' URI).
userLocationEvent	LocationEventType	1	The specific event triggering this notification, e.g. "ENTERING_AREA_EVENT", "LEAVING_AREA_EVENT".
locationInfo	LocationInfo	01	The geographical coordinates where the user is. See note 3.
civicInfo	CivicAddress	01	Contextual information of a user location (e.g. aisle, floor, room number, etc.). See notes 1 and 3.
relativeLocationInfo	RelativeLocationInfo	01	The relative location in a reference system. See note 3.
zoneld	String	01	The identity of the zone. For the events of "ENTERING_AREA_EVENT", it is the zone that the user is currently within. For the event of "LEAVING_AREA_EVENT", it is the zone that the user used to be within. See note 2.
accessPointId	String	01	The identity of the access point. For the events of "ENTERING_AREA_EVENT", it indicates the access point that the user is currently within. For the event of "LEAVING_AREA_EVENT", it indicates the access point that the user used to be within. See note 2.
_links	Structure(inlined)	1	Object containing hyperlinks related to the resource.
>subscription	LinkType	1	A link to the related subscription.

NOTE 1: As specified in [17], clause 6.1.6.2.14.

NOTE 2: As specified in [5], clause 5.2.2.7.

NOTE 3: At least one of these attributes shall be present only when reportingLocationReq is set to TRUE in the UserLocationEventSubscription.

6.4.5 Type: UserLocationPeriodicNotification

This type represents a notification from location server with regards to UE location periodic reporting. The notification is sent by the location server periodically for monitoring the UE location.

The attributes of the UserLocationPeriodicNotification shall follow the indications provided in table 6.4.5-1.

Table 6.4.5-1: Attributes of the UserLocationPeriodicNotification

Attribute name	Data type	Cardinality	Description
notificationType	String	1	Shall be set to "UserLocationPeriodicNotification".
timeStamp	TimeStamp	01	Time stamp.
address	Uri	01	Address of user (e.g. 'sip' URI, 'tel' URI, 'acr' URI).
result	NotificationResult	1	The result of Localization. See note 3.
locationInfo	LocationInfo	01	The geographical coordinates where the user is.
civicInfo	CivicAddress	01	Contextual information of a user location (e.g. aisle, floor, room number, etc.). See note 1.
relativeLocationInfo	RelativeLocationInfo	01	The relative location in a reference system.
zoneld	String	01	The identity of the zone that the user is currently within. See note 2.
accessPointId	String	01	The identity of the access point that the user is currently within. See note 2.
isFinalNotification	Boolean	01	Shall be set to true if it is a final notification.
_links	Structure(inlined)	1	Object containing hyperlinks related to the resource.
>subscription	LinkType	1	A link to the related subscription.

NOTE 1: As specified in [17], clause 6.1.6.2.14.

NOTE 2: As specified in [5], clause 5.2.2.7.

NOTE 3: If the result is SUCCESS, at least one of locationInfo, civicInfo and relativeLocationInfo shall be present.

6.4.6 Type: ZoneLocationEventNotification

This type represents a notification from location server with regards to UE location event happened in a zone. The notification is sent by the location server to inform about the modification of UE location.

The attributes of the ZoneLocationEventNotification shall follow the indications provided in table 6.4.6-1.

Table 6.4.6-1: Attributes of the ZoneLocationEventNotification

Attribute name	Data type	Cardinality	Description
notificationType	String	1	Shall be set to "ZoneLocationEventNotification".
timeStamp	TimeStamp	01	Time stamp.
address	Uri	1	Address of user (e.g. 'sip' URI, 'tel' URI, 'acr' URI).
userLocationEvent	LocationEventType	1	The specific event triggering this notification, e.g. "ENTERING_AREA_EVENT", "LEAVING_AREA_EVENT".
zoneld	String	1	The identity of the zone.
_links	Structure(inlined)	1	Object containing hyperlinks related to the resource.
>subscription	LinkType	1	A link to the related subscription.

6.4.7 Type: ZoneStatusNotification

This type represents a notification from location server with regards to status changing event or user number reaching threshold event happened in a zone.

The attributes of the ZoneStatusNotification shall follow the indications provided in table 6.4.7-1.

Table 6.4.7-1: Attributes of the ZoneStatusNotification

Attribute name	Data type	Cardinality	Description
notificationType	String	1	Shall be set to "ZoneStatusNotification".
timeStamp	TimeStamp	01	Time stamp.
userNumEvent	Enum(inlined)	01	Shall be present when ZoneStatusSubscription includes upperNumberOfUsersZoneThreshold, lowerNumberOfUsersAPThreshold or lowerNumberOfUsersAPThreshold, and the number of users in a zone or an access point crosses the threshold defined in the subscription: 1 = OVER_ZONE_UPPER_THD. 2 = UNDER_ZONE_LOWER_THD. 3 = OVER_AP_UPPER_THD. 4 = UNDER_AP_LOWER_THD.
operationStatus	OperationStatus	01	Shall be present when ZoneStatusSubscription includes operationStatus and the operation status value of an access point meets Serviceable or Unknown defined in the subscription. See note.
zoneld	String	1	The identity of the zone.
accessPointId	String	01	Identifier of an access point (e.g. ap01). Shall be included when userNumEvent related with access point or operationStatus is included.
_links	Structure(inlined)	1	Object containing hyperlinks related to the resource.
>subscription	LinkType	1	A link to the related subscription.
NOTE: As specifie	ed in [5], clause 5.2.3.2.		

6.4.8 Type: UserAreaNotification

This type represents a notification from location server with regards to UE location events happened in an area.

The attributes of the UserAreaNotification shall follow the indications provided in table 6.4.8-1.

Table 6.4.8-1: Attributes of the UserAreaNotification

Attribute name	Data type	Cardinality	Description
notificationType	String	1	Shall be set to "UserAreaNotification".
timeStamp	TimeStamp	01	Time stamp.
address	Uri	1	Address of user (e.g. 'sip' URI, 'tel' URI, 'acr' URI).
locationInfo	LocationInfo	01	The geographical coordinates where the user is. See note 2.
civicInfo	CivicAddress	01	Contextual information of a user location (e.g. aisle, floor, room number, etc.). See notes 1 and 2.
relativeLocationInfo	RelativeLocationInfo	01	The relative location in a reference system. See note 2.
userLocationEvent	LocationEventType	1	The specific event triggering this notification, e.g. "ENTERING_AREA_EVENT", "LEAVING_AREA_EVENT".
_links	Structure(inlined)	1	Object containing hyperlinks related to the resource.
>subscription	LinkType	1	A link to the related subscription.
NOTE 1: As specific	d in [17] clause 6 1 6 2 1/	1	

NOTE 1: As specified in [17], clause 6.1.6.2.14.

NOTE 2: At least one of these attributes shall be present only when reportingLocationReq is set to TRUE in the UserAreaSubscription.

6.4.9 Type: UserDistanceNotification

This type represents a notification from location server with regards to changes in the geographical relationships between monitored users or between monitored users and reference users.

The attributes of the UserDistanceNotification shall follow the indications provided in table 6.4.9-1.

Table 6.4.9-1: Attributes of the UserDistanceNotification

Attribute name	Data type	Cardinality	Description			
notificationType	String	1	Shall be set to "UserDistanceNotification".			
timeStamp	TimeStamp	01	Time stamp.			
monitoredUsers	UserList	1	Indicates the location information related to monitored users.			
distanceEvent	DistanceCriteria	1	Indicates the distance event triggering the notification. See note.			
_links	Structure(inlined)	1	Object containing hyperlinks related to the resource.			
>subscription	LinkType	1	A link to the related subscription.			
NOTE: As specifie	ed in [6], clause 5.2.3.2.					

6.5 Referenced structured data types

6.5.1 Introduction

This clause defines data structures that are referenced from data structures defined in the previous clauses, but can neither be resource representations nor bound to any pub/sub mechanism.

6.5.2 Type: TimeStamp

This type represents a time stamp.

Table 6.5.2-1: Attributes of type TimeStamp

Attribute name	Data type	Cardinality	Description
seconds	Uint32	1	The seconds part of the time. Time is defined as: Unix-time since January 1, 1970, 00:00:00 UTC.
nanoSeconds	Uint32	1	The nanoseconds part of the time. Time is defined as: Unix-time since January 1, 1970, 00:00:00 UTC.

6.5.3 Type: LocationInfo

This data type extends the LocationInfo data type defined in [5], clause 5.2.2.5, and its elements shall follow the notations provided in table 6.5.3-1. The World Geodetic System 1984 (WGS 84) [13] shall be used as the base coordinate reference system for the coding of location information. The listed attributes are aligned to those defined for the Universal Geographical Area Description (GAD) specified in ETSI TS 123 032 [14]. However, attributes are not limited to the reporting of location information obtained from a 3GPP based access network. For instance, location information from WLAN may also include uncertainty information [15]. In addition, the source of the location information is not limited to GNSS reports from the end user device and may be provided an entity associated with the underlying access network, or even by a specific MEC application.

Table 6.5.3-1: Definition of type LocationInfo

Attribute name	Data type	Cardinality	Description
latitude	Float	1N	Location latitude, expressed in the range -90° to +90°.
			Cardinality greater than one only if "shape" equals 7.
longitude	Float	1N	Location longitude, expressed in the range -180° to +180°.
			Cardinality greater than one only if "shape" equals 7.
altitude	Float	01	Location altitude relative to the WGS84 ellipsoid surface.
accuracy	UnsignedInt	01	Horizontal accuracy/(semi-major) uncertainty of location
			provided in meters, as defined in [14]. Present only if "shape"
			equals 4, 5 or 6.

Attribute name	Data type	Cardinality	Description	
accuracySemiMinor	UnsignedInt	01	Horizontal accuracy/(semi-major) uncertainty of location provided in meters, as defined in [14]. Present only if "shape" equals 4, 5 or 6.	
accuracyAltitude	UnsignedInt	01	Altitude accuracy/uncertainty of location provided in meters, as defined in [14]. Present only if "shape" equals 3 or 4.	
orientationMajorAxis	UnsignedInt	01	Angle of orientation of the major axis, expressed in the range 0° to 180°, as defined in [14]. Present only if "shape" equals 4 or 6.	
confidence	UnsignedInt	01	Confidence by which the position of a target entity is known to be within the shape description, expressed as a percentage and defined in [14]. Present only if "shape" equals 1, 4 or 6.	
innerRadius	UnsignedInt	01	Present only if "shape" equals 6.	
uncertaintyRadius	UnsignedInt	01	Present only if "shape" equals 6.	
offsetAngle	UnsignedInt	01	Present only if "shape" equals 6.	
includedAngle	UnsignedInt	01	Present only if "shape" equals 6.	
shape	Enum (inlined)	1	Shape information, as detailed in [14], associated with the reported location coordinate: 1 = ELLIPSOID_ARC. 2 = ELLIPSOID_POINT. 3 = ELLIPSOID_POINT_ALTITUDE. 4 = ELLIPSOID_POINT_ALTITUDE_UNCERT_ELLIPSOID. 5 = ELLIPSOID_POINT_UNCERT_CIRCLE. 6 = ELLIPSOID_POINT_UNCERT_ELLIPSE. 7 = POLYGON.	
velocity	Structure (inlined)	01	Structure with attributes relating to the target entity's velocity, as defined in [14].	
>velocityType	Enum (inlined)	1	Velocity information, as detailed in [14], associated with the reported location coordinate: 1 = HORIZONTAL. 2 = HORIZONTAL_VERTICAL. 3 = HORIZONTAL_UNCERT. 4 = HORIZONTAL_VERTICAL_UNCERT.	
>bearing	UnsignedInt	1	Bearing, expressed in the range 0° to 360°, as defined in [14].	
>horizontalSpeed	UnsignedInt	1	Horizontal speed, expressed in km/h and defined in [14].	
>uncertainty	UnsignedInt	01	Horizontal uncertainty, as defined in [14]. Present only if "velocityType" equals 3 or 4.	
>verticalSpeed	Int	01	Vertical speed, expressed in km/h and defined in [14]. Present only if "velocityType" equals 2 or 4.	
>verticalUncertainty	UnsignedInt	01	Vertical uncertainty, as defined in [14]. Present only if "velocityType" equals 4.	

6.5.4 Type: WebsockNotifConfig

This type represents configuration for the delivery of subscription notifications over Websockets per the pattern defined in defined in clause 6.12a of ETSI GS MEC 009 [4].

Table 6.5.4-1: Attributes of the WebsockNotifConfig

Attribute name	Data type	Cardinality	Description
websocketUri	Uri		Set by location server to indicate to the service consumer the Websocket URI to be used for delivering notifications.
requestWebsocketUri	Boolean		Set to true by the service consumer to indicate that Websocket delivery is requested.

6.5.5 Type: UserEventPara

This type represents some requirements about reporting the event of user location.

Table 6.5.5-1: Attributes of the UserEventPara

Attribute name	Data type	Cardinality	Description	
reportingLocationReq	boolean	01	This IE shall be set to true if a location estimate is required for each event report.	
accessPointList	Array(String)	0N	One or more access points forming a monitoring area that could be any shape. See note 1.	
zoneld	String	01	Identifier of zone (e.g. zone001) to monitor. See note 1.	
occurrenceInfo	OccurrenceInfo	01	One time only report indication. See note 2.	
NOTE 1: Only one of accessPointList and zoneld may be present.				
NOTE 2: As specified in [17], clause 6.1.6.3.16.				

6.5.6 Type: ReportingCtrl

This type represents the parameters that control the report times and frequency.

Table 6.5.6-1: Attributes of type ReportingCtrl

Attribute name	Data type	Cardinality	Description
minimumInterval	UnsignedInt	01	Minimum interval between reports in case frequently reporting. Unit is second.
maximumFrequency	UnsignedInt	01	Maximum frequency (in seconds) of notifications per subscription.
maximumCount	UnsignedInt	01	Maximum number of notifications. For no maximum, either do not include this element or specify a value of zero. Default value is 0.

6.5.7 Type: AreaInfo

This type represents the parameters that describe an area.

Table 6.5.7-1: Attributes of type Arealnfo

Attribute name	Data type	Cardinality	Description
shape	Enum(inlined)	1	The shape of the area monitored: 1 = CIRCLE. 2 = POLYGON.
points	Array(Point)	1N	Shall include one point if the shape is CIRCLE. Shall include 3-15 points if the shape is POLYGON.
radius	UnsignedInt	01	Shall be present if the shape is CIRCLE.

6.5.8 Type: Point

This type represents the geographical location of a point.

Table 6.5.8-1: Attributes of type Point

Attribute name	Data type	Cardinality	Description
latitude	Float	1	Location latitude, expressed in the
			range -90° to +90°.
longitude	Float	1	Location longitude, expressed in the range
			-180° to +180°.

6.6 Mapping of Identifiers

6.6.1 accessPointId

With respect to identifiers assigned to access points in a cellular deployment, the accessPointId shall equal to an E-CGI concatenated with a Cell Portion ID as defined in ETSI TS 129 171 [8], i.e.:

• accessPointId = <E-CGI><Cell Portion ID>

where the Cell Portion ID may not exist, if the cell does not contain portions.

6.6.2 userld

The Location Service allows using the UE's IP address as a user identifier. The OMA API [5] does not explicitly list IP address as a user identifier option (i.e. as part of the "address" Element of UserInfo). Therefore to satisfy the requirements of the Location Service, if a user identifier of type anyURI is in the form of an IP address, the "acr" scheme shall be used, followed by the UE's IP address, i.e.:

• address = acr:<UE's IP address>

where the format of the UE's IP address shall be an IP literal encapsulated within square brackets or an Ipv4 address in dotted-decimal form.

NOTE: The "acr" scheme can also be used to convey user identifiers other than an IP address, e.g. an alias.

6.7 Referenced simple data types and enumerations

6.7.1 Introduction

This clause defines simple data types and enumerations that can be referenced from data structures defined in the previous clauses.

6.7.2 Type: LinkType

This type represents a type of link and may be referenced from data structures.

Table 6.7.2-1: Definition of type LinkType

Attribute name	Data type	Cardinality	Description
href	Uri	1	URI referring to a resource.

6.7.3 Enumeration: LocationEventType

This type represents specified event types for UE location report.

Table 6.7.3-1: Enumeration LocationEventType

Type name	Description
"ENTERING_AREA_EVENT"	Entering area reporting event.
"LEAVING_AREA_EVENT"	Leaving area reporting event.

6.7.4 Enumeration: NotificationResult

This enumeration represents the result of a localization associated with a notification.

Table 6.7.4-1: Enumeration NotificationResult

Type name	Description	
SUCCESS	Localization is successful.	
ABNORMAL	Localization is failed due to timeout or other unspecific	
	errors.	

6.7.5 Enumeration: ConnectionType

This enumeration represents the connection type of an access point.

Table 6.7.5-1: Enumeration ConnectionType

Type name	Description
	Access point provides a LTE-Femto connection.
Wi-Fi [®]	Access point provides a Wi-Fi® connection.
WiMAX [®]	Access point provides a WiMAX® connection.
5G NR	Access point provides a 5G NR connection.
UNKNOWN	Access point connection type is unknown.

7 API definition

7.1 Introduction

This clause defines the resources and operations of the Location Service API.

7.2 Global definitions and resource structure

All resource URLs of this API shall have the following root:

{apiRoot}/location/{apiVersion}/

"apiRoot" is discovered using the service registry, it includes the scheme ("http" or "https"), host and optional port, and an optional prefix string. The "apiVersion" shall be set to "v2" for the current version of the present document. It includes the scheme ("http" or "https"), host and optional port, and an optional prefix string.

This API shall support HTTP over TLS (also known as HTTPS) using TLS version 1.2 as defined by IETF RFC 5246 [10]). TLS 1.3 (including the new specific requirements for TLS 1.2 implementations) defined by IETF RFC 8446 [16] should be supported. HTTP without TLS shall not be used. Versions of TLS earlier than 1.2 shall neither be supported nor used.

The content format of JSON shall be supported and signalled by setting the content type header to "application/json".

This API supports additional application-related error information to be provided in the HTTP response when an error occurs. See clause 6.15 of ETSI GS MEC 009 [4] for more information.

This API shall require the use of the Oauth 2.0 client credentials grant type according to IETF RFC 6749 [11] with bearer tokens according to IETF RFC 6750 [12]. See ETSI GS MEC 009 [4], clause 6.16 for more information. How the token endpoint and client credentials are provisioned into the MEC applications is out of scope of the present document.

Figure 7.2-1 illustrates the resource URI structure of this API.

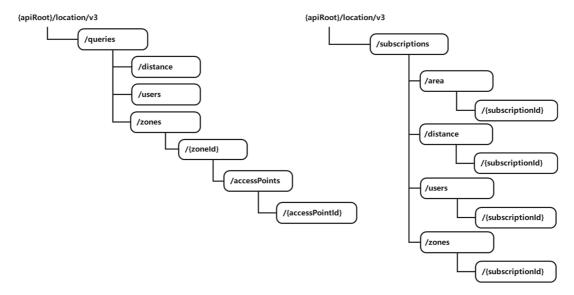


Figure 7.2-1: Resource URI structure of the Location API

Table 7.2-1 provides an overview of the resources defined by the present specification for the MEC location API, and the applicable HTTP methods.

Table 7.2-1: Resources and methods overview

Resource name	Resource URI		Meaning	
users	/queries/users	GET	UE Location Lookup of a specific UE or group of UEs.	
zones	/queries/zones	GET	Zones information Lookup.	
individual zone	/queries/zones/{zoneId}	GET	Zones information Lookup.	
accessPoints	/queries/zones/{zoneId}/accessPoints	GET	Radio Node Location Lookup.	
individual accessPoint	/queries/zones/{zoneId}/accessPoints/{a ccessPointId}	GET	Radio Node Location Lookup.	
distance	/queries/distance/	GET	UE Distance Lookup of a specific UE.	
user_subscriptions	/subscriptions/users/	GET	Retrieves information about the subscriptions for the requestor.	
		POST	Create subscription to UE location.	
Individual user_subscription	subscriptions/users/{subscriptionId}	GET	Retrieve subscription information.	
		PUT	Updates a subscription information.	
		DELETE	Delete a subscription.	
zone_subscriptions	/subscriptions/zones	GET	Retrieves all active subscriptions to zone notifications.	
		POST	Creates a subscription to zone notifications.	
individual zone_subscription	/subscriptions/zones/{subscriptionId}	GET	Retrieve zone subscription information.	
		PUT	Updates a zone subscription information.	
		DELETE	Cancel a zone subscription.	
distance_subscriptions	/subscriptions/distance	GET	Retrieves all active subscriptions to distance change notifications.	
		POST	Creates a subscription for distance change notification.	
individual distance subscription	/subscriptions/distance/{subscriptionId}	GET	Retrieve user distance subscription information.	
		PUT	Updates a user distance subscription information.	
		DELETE	Cancel a subscription.	

Resource name	Resource URI	HTTP method	Meaning
area_subscriptions	/subscriptions/area		Retrieves information about the subscriptions for this requestor.
			Creates subscription to area notifications.
individual area_subscription	/subscriptions/area/{subscriptionId}	GET	Retrieve subscription information.
		PUT	Updates a subscription information.
		DELETE	Cancel a subscription.

7.3 Void

7.4 Resource: users

7.4.1 Description

This resource is queried to retrieve location information about a specific UE or a group of UEs.

7.4.2 Resource definition

Resource URI: {apiRoot}/location/v3/queries/users

This resource shall support the resource URI variables defined in table 7.4.2-1.

Table 7.4.2-1: Resource URI variables for resource "users"

Name	Definition		
apiRoot	See clause 7.2.		

7.4.3 Resource methods

7.4.3.1 GET

The GET method is used to query location information about a specific UE or a group of UEs.

This method shall support the URI query parameters, request and response data structures, and response codes, as specified in tables 7.4.3.1-1 and 7.4.3.1-2.

Table 7.4.3.1-1: URI query parameters supported by the GET method on this resource

Name	Data type	Cardinality	Remarks
zoneld	String	0N	Identifier of zone (e.g. zone001).
accessPointId	String	0N	Identifier of access point (e.g. 001010000000000000000000000000000000
address	AnyUri	0N	Address of users (e.g. 'sip' URI, 'tel' URI, 'acr' URI). See note.
NOTE: In order to perform the UE Location Lookup for a specific UE or a group of specific UEs, the filtering parameter			
"address" shall be used.			

Table 7.4.3.1-2: Data structures supported by the GET request/response on this resource

Request body	Data type	Cardinality	Remarks		
Request body	n/a				
	Data type	Cardinality	Response Codes	Remarks	
	UserList	1	200 OK	Upon success, a response body containing the list of user location information is returned.	
	ProblemDetails	01	400 Bad Request	It is used to indicate that incorrect parameters were passed to the request.	
				In the returned ProblemDetails structure, the "detail" attribute should convey more information about the error.	
	ProblemDetails	01	401 Unauthorized	It is used when the client did not submit credentials.	
				In the returned ProblemDetails structure, the "detail" attribute should convey more information about the error.	
_	ProblemDetails	1	403 Forbidden	The operation is not allowed given the current status of the resource.	
Response body				More information shall be provided in the "detail" attribute of the "ProblemDetails" structure.	
	ProblemDetails	01	404 Not Found	It is used when a client provided a URI that cannot be mapped to a valid resource URI.	
				In the returned ProblemDetails structure, the "detail" attribute should convey more information about the error.	
	ProblemDetails	01	406 Not Acceptable	It is used to indicate that the server cannot provide the any of the content formats supported by the client.	
				In the returned ProblemDetails structure, the "detail" attribute should convey more information about the error.	
	ProblemDetails	01	429 Too Many Requests	It is used when a rate limiter has triggered. In the returned ProblemDetails structure, the	
			requests	"detail" attribute should convey more information about the error.	

7.4.3.2 PUT

Not applicable.

7.4.3.3 PATCH

Not applicable.

7.4.3.4 POST

Not applicable.

7.4.3.5 DELETE

Not applicable.

7.5 Resource: user_subscriptions

7.5.1 Description

This resource contains various resources related to subscriptions for notifications related to location.

7.5.2 Resource definition

Resource URI: {apiRoot}/location/v3/subscriptions/users/

This resource shall support the resource URI variables defined in table 7.5.2-1.

Table 7.5.2-1: Resource URI variables for resource "user_subscriptions"

Name	Definition
apiRoot	See clause 7.2.

7.5.3 Resource methods

7.5.3.1 GET

The GET method is used to request information about the subscriptions for this requestor. Upon success, the response contains entity body with the list of links to the subscriptions that are present for the requestor.

This method shall support the URI query parameters, request and response data structures, and response codes, as specified in tables 7.5.3.1-1 and 7.5.3.1-2.

Table 7.5.3.1-1: URI query parameters supported by the GET method on this resource

Name	Data type	Cardinality	Remarks
subscription_type	String	01	Query parameter to filter on a specific subscription type. Permitted values: • event. • periodic.
address	Uri	01	Address of user (e.g. 'sip' URI, 'tel' URI, 'acr' URI).

Table 7.5.3.1-2: Data structures supported by the GET request/response on this resource

Request body	Data type	Cardinality	Remarks		
Request body	n/a				
	Data type	Cardinality	Response Codes	Remarks	
	NotificationSubs criptionList	1	200 OK	Upon success, a response body containing the list of links to requestor's subscriptions is returned.	
	ProblemDetails	01	400 Bad Request	It is used to indicate that incorrect parameters were passed to the request.	
				In the returned ProblemDetails structure, the "detail" attribute should convey more information about the error.	
	ProblemDetails	01	401 Unauthorized	It is used when the client did not submit credentials.	
				In the returned ProblemDetails structure, the "detail" attribute should convey more information about the error.	
_	ProblemDetails	1	403 Forbidden	The operation is not allowed given the current status of the resource.	
Response body				More information shall be provided in the "detail" attribute of the "ProblemDetails" structure.	
	ProblemDetails	01	404 Not Found	It is used when a client provided a URI that cannot be mapped to a valid resource URI.	
				In the returned ProblemDetails structure, the "detail" attribute should convey more information about the error.	
	ProblemDetails	01	406 Not Acceptable	It is used to indicate that the server cannot provide the any of the content formats supported by the client.	
				In the returned ProblemDetails structure, the "detail" attribute should convey more information about the error.	
	ProblemDetails	01	429 Too Many Requests	It is used when a rate limiter has triggered. In the returned ProblemDetails structure, the	
			Nequesis	"detail" attribute should convey more information about the error.	

7.5.3.2 PUT

Not applicable.

7.5.3.3 PATCH

Not applicable.

7.5.3.4 POST

The POST method is used to create a new subscription to UE location notifications. Upon success, the response contains entity body describing the created subscription.

This method shall support the request and response data structures, and response codes, as specified in table 7.5.3.4-1.

Table 7.5.3.4-1: Data structures supported by the POST request/response on this resource

	Data type	Cardinality		Remarks
	{NotificationSubs	1		in the request contains data type of the specific UE
Request body	cription}			ubscription that is to be created, where the data type
				d below and defined in clauses 6.3.4 and 6.3.5: ocationEventSubscription.
				ocationPeriodicSubscription.
	Data type	Cardinality	Response	Remarks
			Codes	
	{NotificationSubs cription}	1	201 Created	Indicates successful resource creation, where the resource URI shall be returned in the HTTP Location header field.
				In the returned NotificationSubscription structure, the created subscription is described using the appropriate data type from the list below and as defined in clauses 6.3.4 and 6.3.5: UserLocationEventSubscription. UserLocationPeriodicSubscription.
	ProblemDetails	01	400 Bad	It is used to indicate that incorrect parameters were
	T Toblom Bottano	0	Request	passed to the request.
				In the returned ProblemDetails structure, the "detail" attribute should convey more information
				about the error.
	ProblemDetails	01	401 Unauthorized	It is used when the client did not submit credentials.
Pagnanga				In the returned ProblemDetails structure, the "detail" attribute should convey more information about the error.
Response body	ProblemDetails	1	403 Forbidden	The operation is not allowed given the current status of the resource.
				More information shall be provided in the "detail" attribute of the "ProblemDetails" structure.
	ProblemDetails	01	404 Not Found	It is used when a client provided a URI that cannot be mapped to a valid resource URI.
				In the returned ProblemDetails structure, the "detail" attribute should convey more information about the error.
	ProblemDetails	01	406 Not Acceptable	It is used to indicate that the server cannot provide the any of the content formats supported by the client.
				In the returned ProblemDetails structure, the "detail" attribute should convey more information about the error.
	ProblemDetails	01	415 Unsupported Media Type	It is used to indicate that the server or the client does not support the content type of the entity body.
				In the returned ProblemDetails structure, the "detail" attribute should convey more information about the error.

	ProblemDetails	01	422	It is used to indicate that the server understands
			Unprocessable	the content type of the request entity and that the
			Entity	syntax of the request entity is correct but that the
				server is unable to process the contained
				instructions. This error condition can occur if an
				JSON request body is syntactically correct but
				semantically incorrect, for example if the target
				area for the request is considered too large. This
				error condition can also occur if the capabilities
				required by the request are not supported.
				In the returned ProblemDetails structure, the
				"detail" attribute should convey more information
-				about the error.
	ProblemDetails	01		It is used when a rate limiter has triggered.
			Requests	
				In the returned ProblemDetails structure, the
				"detail" attribute should convey more information
				about the error.

7.5.3.5 DELETE

Not applicable.

7.6 Resource: individual user_subscription

7.6.1 Description

This resource represents a subscription that the client has created to receive location event notifications.

7.6.2 Resource definition

Resource URI: {apiRoot}/location/v3/subscriptions/users/{subscriptionId}

This resource shall support the resource URI variables defined in table 7.6.2-1.

Table 7.6.2-1: Resource URI variables for resource "individual user_subscription"

Name	Definition
apiRoot	See clause 7.2.
subscriptionId	Refers to created subscription, where the Location API allocates a unique resource name for this
	subscription. The resource name can be also used to identify the resource.

7.6.3 Resource methods

7.6.3.1 GET

The GET method is used to retrieve information about this subscription. Upon success, the response contains entity body with the data type describing the subscription.

This method shall support the URI query parameters, request and response data structures, and response codes, as specified in tables 7.6.3.1-1 and 7.6.3.1-2.

Table 7.6.3.1-1: URI query parameters supported by the GET method on this resource

Name	Data type	Cardinality	Remarks
n/a			

Table 7.6.3.1-2: Data structures supported by the GET request/response on this resource

Request	Data type	Cardinality		Remarks
body	n/a		_	
	Data type	Cardinality	Response Codes	Remarks
	{NotificationSubscription}	1	200 OK	Upon success, a response body containing data type describing the specific Location event subscription is returned. The allowed data types for subscriptions are defined in clauses 6.3.4 and 6.3.5: • UserLocationEventSubscription.
	ProblemDetails	0.1	400 Bad	 UserLocationPeriodicSubscription.
	ProblemDetails	01	Request	It is used to indicate that incorrect parameters were passed to the request.
				In the returned ProblemDetails structure, the "detail" attribute should convey more information about the error.
	ProblemDetails	01	401 Unauthorized	It is used when the client did not submit credentials.
				In the returned ProblemDetails structure, the "detail" attribute should convey more information about the error.
Response body	ProblemDetails	1	403 Forbidden	The operation is not allowed given the current status of the resource.
				More information shall be provided in the "detail" attribute of the "ProblemDetails" structure.
	ProblemDetails	01	404 Not Found	It is used when a client provided a URI that cannot be mapped to a valid resource URI.
				In the returned ProblemDetails structure, the "detail" attribute should convey more information about the error.
	ProblemDetails	01	406 Not Acceptable	It is used to indicate that the server cannot provide the any of the content formats supported by the client.
				In the returned ProblemDetails structure, the "detail" attribute should convey more information about the error.
	ProblemDetails	01	429 Too Many Requests	It is used when a rate limiter has triggered. In the returned ProblemDetails structure, the "detail" attribute should convey more information about the error.

7.6.3.2 PUT

The PUT method is used to update the existing subscription. PUT method in this case has "replace" semantics. Upon successful operation, the target resource is updated with new Data Type received within the message body of the PUT request.

This method shall support the URI query parameters, request and response data structures, and response codes, as specified in tables 7.6.3.2-1 and 7.6.3.2-2.

Table 7.6.3.2-1: URI query parameters supported by the PUT method on this resource

Name	Data type	Cardinality	Remarks
n/a			

Table 7.6.3.2-2: Data structures supported by the PUT request/response on this resource

	Data type	Cardinality		Remarks
Request body	{NotificationSubscription}	1	request. The allo in clauses 6.3.4 • UserLo	Subscription is included as entity body of the owed data types for subscriptions are defined and 6.3.5: cationEventSubscription. cationPeriodicSubscription.
	Data type	Cardinality	Response Codes	Remarks
	{NotificationSubscription}	1	200 OK	Upon success, a response body containing data type describing the updated subscription is returned. The allowed data types for subscriptions are defined in clauses 6.3.4 and 6.3.5: • UserLocationEventSubscription. • UserLocationPeriodicSubscription.
	ProblemDetails	01	400 Bad Request	It is used to indicate that incorrect parameters were passed to the request. In the returned ProblemDetails structure, the "detail" attribute should convey more information about the error.
	ProblemDetails	01	401 Unauthorized	It is used when the client did not submit credentials. In the returned ProblemDetails structure, the "detail" attribute should convey more information about the error.
Response body	ProblemDetails	1	403 Forbidden	The operation is not allowed given the current status of the resource. More information shall be provided in the "detail" attribute of the "ProblemDetails" structure.
	ProblemDetails	01	404 Not Found	It is used when a client provided a URI that cannot be mapped to a valid resource URI. In the returned ProblemDetails structure, the "detail" attribute should convey more information about the error.
	ProblemDetails	01	406 Not Acceptable	It is used to indicate that the server cannot provide the any of the content formats supported by the client. In the returned ProblemDetails structure, the "detail" attribute should convey more information about the error.
	ProblemDetails	01	412 Precondition Failed	It is used when a condition has failed during conditional requests, e.g. when using Etags to avoid write conflicts when using PUT. In the returned ProblemDetails structure, the "detail" attribute should convey more information about the error.

Prob	olemDetails	01	422 Unprocessable Entity	It is used to indicate that the server understands the content type of the request entity and that the syntax of the request entity is correct but that the server is unable to process the contained instructions. This error condition can occur if an JSON request body is syntactically correct but semantically incorrect, for example if the target area for the request is considered too large. This error condition can also occur if the capabilities required by the request are not supported. In the returned ProblemDetails structure, the "detail" attribute should convey more information about the error.
Prob	olemDetails	01	429 Too Many Requests	It is used when a rate limiter has triggered. In the returned ProblemDetails structure, the "detail" attribute should convey more information about the error.

7.6.3.3 PATCH

Not applicable.

7.6.3.4 POST

Not applicable.

7.6.3.5 DELETE

The DELETE method is used to cancel the existing subscription. Cancellation can be made by deleting the resource that represents existing subscription.

This method shall support the URI query parameters, request and response data structures, and response codes, as specified in tables 7.6.3.5-1 and 7.6.3.5-2.

Table 7.6.3.5-1: URI query parameters supported by the DELETE method on this resource

Name	Data type	Cardinality	Remarks
n/a			

Table 7.6.3.5-2: Data structures supported by the DELETE request/response on this resource

Request	Data type	Cardinality		Remarks
body	n/a			
	Data type	Cardinality	Response Codes	Remarks
	n/a		204 No Content	Upon success, a response 204 No Content without any response body is returned.
	ProblemDetails	01	401 Unauthorized	It is used when the client did not submit credentials.
				In the returned ProblemDetails structure, the "detail" attribute should convey more information about the error.
	ProblemDetails	1	403 Forbidden	The operation is not allowed given the current status of the resource.
Response body				More information shall be provided in the "detail" attribute of the "ProblemDetails" structure.
	ProblemDetails	01	404 Not Found	It is used when a client provided a URI that cannot be mapped to a valid resource URI.
				In the returned ProblemDetails structure, the "detail" attribute should convey more information about the error.
	ProblemDetails	01	429 Too Many Requests	It is used when a rate limiter has triggered.
			, , ,	In the returned ProblemDetails structure, the "detail" attribute should convey more information about the error.

7.7 Resource: zones

7.7.1 Description

This resource is queried to retrieve the information about a specific zone or a list of zones.

7.7.2 Resource definition

Resource URI: {apiRoot}/location/v3/queries/zones

This resource shall support the resource URI variables defined in table 7.7.2-1.

Table 7.7.2-1: Resource URI variables for resource "zones"

Name	Definition
apiRoot	See clause 7.2.

7.7.3 Resource methods

7.7.3.1 GET

The GET method is used to query the information about one or more specific zones or a list of zones.

This method shall support the URI query parameters, request and response data structures, and response codes, as specified in tables 7.7.3.1-1 and 7.7.3.1-2.

Table 7.7.3.1-1: URI query parameters supported by the GET method on this resource

Name	Data type	Cardinality	Remarks
zoneld	String	0N	Identifier of zone (e.g. zone001).

Table 7.7.3.1-2: Data structures supported by the GET request/response on this resource

Request body	Data type	Cardinality		Remarks
Request body	n/a			
	Data type	Cardinality	Response Codes	Remarks
	ZoneList	1	200 OK	Upon success, a response body containing the list of zone information is returned.
	ProblemDetails	01	400 Bad Request	It is used to indicate that incorrect parameters were passed to the request.
				In the returned ProblemDetails structure, the "detail" attribute should convey more information about the error.
	ProblemDetails	01	401 Unauthorized	It is used when the client did not submit credentials.
				In the returned ProblemDetails structure, the "detail" attribute should convey more information about the error.
_	ProblemDetails	1	403 Forbidden	The operation is not allowed given the current status of the resource.
Response body				More information shall be provided in the "detail" attribute of the "ProblemDetails" structure.
	ProblemDetails	01	404 Not Found	It is used when a client provided a URI that cannot be mapped to a valid resource URI.
				In the returned ProblemDetails structure, the "detail" attribute should convey more information about the error.
	ProblemDetails	01	406 Not Acceptable	It is used to indicate that the server cannot provide the any of the content formats supported by the client.
				In the returned ProblemDetails structure, the "detail" attribute should convey more information about the error.
	ProblemDetails	01	429 Too Many Requests	It is used when a rate limiter has triggered. In the returned ProblemDetails structure, the
			Toquoto	"detail" attribute should convey more information about the error.

7.7.3.2 PUT

Not applicable.

7.7.3.3 PATCH

Not applicable.

7.7.3.4 POST

Not applicable.

7.7.3.5 DELETE

Not applicable.

7.8 Resource: individual zone

7.8.1 Description

This resource is queried to retrieve the information about a specific zone.

7.8.2 Resource definition

Resource URI: {apiRoot}/location/v3/queries/zones/{zoneId}

This resource shall support the resource URI variables defined in table 7.8.2-1.

Table 7.8.2-1: Resource URI variables for resource "individual zone"

Name	Definition
apiRoot	See clause 7.2.

7.8.3 Resource methods

7.8.3.1 GET

The GET method is used to query the information about a specific zone.

This method shall support the URI query parameters, request and response data structures, and response codes, as specified in tables 7.8.3.1-1 and 7.8.3.1-2.

Table 7.8.3.1-1: URI query parameters supported by the GET method on this resource

Name	Data type	Cardinality	Remarks
n/a			

Table 7.8.3.1-2: Data structures supported by the GET request/response on this resource

Request body	Data type	Cardinality		Remarks
Request body	n/a			
	Data type	Cardinality	Response Codes	Remarks
	ZoneInfo	1	200 OK	Upon success, a response body containing the zone information is returned.
	ProblemDetails	01	400 Bad Request	It is used to indicate that incorrect parameters were passed to the request.
Response				In the returned ProblemDetails structure, the "detail" attribute should convey more information about the error.
body	ProblemDetails	01	401 Unauthorized	It is used when the client did not submit credentials.
				In the returned ProblemDetails structure, the "detail" attribute should convey more information about the error.
	ProblemDetails	1	403 Forbidden	The operation is not allowed given the current status of the resource.
				More information shall be provided in the "detail" attribute of the "ProblemDetails" structure.

ProblemDetails	01	404 Not Found	It is used when a client provided a URI that cannot be mapped to a valid resource URI. In the returned ProblemDetails structure, the "detail" attribute should convey more information about the error.
ProblemDetails	01	406 Not Acceptable	It is used to indicate that the server cannot provide the any of the content formats supported by the client. In the returned ProblemDetails structure, the "detail" attribute should convey more information about the error.
ProblemDetails	01	429 Too Many Requests	It is used when a rate limiter has triggered. In the returned ProblemDetails structure, the "detail" attribute should convey more information about the error.

7.8.3.2 PUT

Not applicable.

7.8.3.3 PATCH

Not applicable.

7.8.3.4 POST

Not applicable.

7.8.3.5 DELETE

Not applicable.

7.9 Resource: accessPoints

7.9.1 Description

This resource is queried to retrieve the information about one or more specific access points or a list of access points under a zone.

7.9.2 Resource definition

Resource URI: {apiRoot}/location/v3/queries/zones/{zoneId}/accessPoints

This resource shall support the resource URI variables defined in table 7.9.2-1.

Table 7.9.2-1: Resource URI variables for resource "accessPoints"

Name	Definition
apiRoot	See clause 7.2.

7.9.3 Resource methods

7.9.3.1 GET

The GET method is used to query the information about a specific access point or a list of access points under a zone.

This method shall support the URI query parameters, request and response data structures, and response codes, as specified in tables 7.9.3.1-1 and 7.9.3.1-2.

Table 7.9.3.1-1: URI query parameters supported by the GET method on this resource

Name	Data type	Cardinality	Remarks
accessPointId	String	0N	Identifier of access point (e.g. 001010000000000000000000000000000000

Table 7.9.3.1-2: Data structures supported by the GET request/response on this resource

Poguest body	Data type	Cardinality		Remarks
Request body	n/a			
	Data type	Cardinality	Response Codes	Remarks
	AccessPointList	1	200 OK	Upon success, a response body containing the list of access point information is returned.
	ProblemDetails	01	400 Bad Request	It is used to indicate that incorrect parameters were passed to the request.
				In the returned ProblemDetails structure, the "detail" attribute should convey more information about the error.
	ProblemDetails	01	401 Unauthorized	It is used when the client did not submit credentials.
				In the returned ProblemDetails structure, the "detail" attribute should convey more information about the error.
	ProblemDetails	1	403 Forbidden	The operation is not allowed given the current status of the resource.
Response body				More information shall be provided in the "detail" attribute of the "ProblemDetails" structure.
	ProblemDetails	01	404 Not Found	It is used when a client provided a URI that cannot be mapped to a valid resource URI.
				In the returned ProblemDetails structure, the "detail" attribute should convey more information about the error.
	ProblemDetails	01	406 Not Acceptable	It is used to indicate that the server cannot provide the any of the content formats supported by the client.
				In the returned ProblemDetails structure, the "detail" attribute should convey more information about the error.
	ProblemDetails	01	429 Too Many	It is used when a rate limiter has triggered.
			Requests	In the returned ProblemDetails structure, the "detail" attribute should convey more information about the error.

7.9.3.2 PUT

Not applicable.

7.9.3.3 PATCH

Not applicable.

7.9.3.4 POST

Not applicable.

7.9.3.5 DELETE

Not applicable.

7.10 Resource: individual accessPoint

7.10.1 Description

This resource is queried to retrieve the information about a specific access point under a zone.

7.10.2 Resource definition

Resource URI: {apiRoot}/location/v3/queries/zones/{zoneId}/accessPoints/{accessPointId}

This resource shall support the resource URI variables defined in table 7.10.2-1.

Table 7.10.2-1: Resource URI variables for resource "individual accessPoint"

Name	Definition
apiRoot	See clause 7.2.

7.10.3 Resource methods

7.10.3.1 GET

The GET method is used to query the information about a specific access point under a zone.

This method shall support the URI query parameters, request and response data structures, and response codes, as specified in tables 7.10.3.1-1 and 7.10.3.1-2.

Table 7.10.3.1-1: URI query parameters supported by the GET method on this resource

Name	Data type	Cardinality	Remarks
n/a			

Table 7.10.3.1-2: Data structures supported by the GET request/response on this resource

Request body	Data type	Cardinality		Remarks
Request body	n/a			
	Data type	Cardinality	Response Codes	Remarks
	AccessPointInfo	1	200 OK	Upon success, a response body containing the access point information is returned.
	ProblemDetails	01	400 Bad Request	It is used to indicate that incorrect parameters were passed to the request.
				In the returned ProblemDetails structure, the "detail" attribute should convey more information about the error.
	ProblemDetails	01	401 Unauthorized	It is used when the client did not submit credentials.
				In the returned ProblemDetails structure, the "detail" attribute should convey more information about the error.
	ProblemDetails	1	403 Forbidden	The operation is not allowed given the current status of the resource.
Response body				More information shall be provided in the "detail" attribute of the "ProblemDetails" structure.
	ProblemDetails	01	404 Not Found	It is used when a client provided a URI that cannot be mapped to a valid resource URI.
				In the returned ProblemDetails structure, the "detail" attribute should convey more information about the error.
	ProblemDetails	01	406 Not Acceptable	It is used to indicate that the server cannot provide the any of the content formats supported by the client.
				In the returned ProblemDetails structure, the "detail" attribute should convey more information about the error.
	ProblemDetails	01	429 Too Many Requests	It is used when a rate limiter has triggered. In the returned ProblemDetails structure, the
			. 1040010	"detail" attribute should convey more information about the error.

7.10.3.2 PUT

Not applicable.

7.10.3.3 PATCH

Not applicable.

7.10.3.4 POST

Not applicable.

7.10.3.5 DELETE

Not applicable.

7.11 Resource: zone_subscriptions

7.11.1 Description

This resource contains various resources related to subscriptions for notifications related to location.

7.11.2 Resource definition

Resource URI: {apiRoot}/location/v3/subscriptions/zones

This resource shall support the resource URI variables defined in table 7.11.2-1.

Table 7.11.2-1: Resource URI variables for resource "zone_subscriptions"

Name	Definition		
apiRoot	See clause 7.2.		

7.11.3 Resource methods

7.11.3.1 GET

The GET method is used to request information about the subscriptions for this requestor. Upon success, the response contains entity body with the list of links to the subscriptions that are present for the requestor.

This method shall support the URI query parameters, request and response data structures, and response codes, as specified in tables 7.11.3.1-1 and 7.11.3.1-2.

Table 7.11.3.1-1: URI query parameters supported by the GET method on this resource

Name	Data type	Cardinality	Remarks
subscription_type	String		Query parameter to filter on a specific subscription type. Permitted values: • event. • status.
zoneld	String	01	The identity of the zone.

Table 7.11.3.1-2: Data structures supported by the GET request/response on this resource

Poguest body	Data type	Cardinality		Remarks
Request body	n/a			
	Data type	Cardinality	Response Codes	Remarks
	NotificationSubs criptionList	1	200 OK	Upon success, a response body containing the list of links to requestor's subscriptions is returned.
	ProblemDetails	01	400 Bad Request	It is used to indicate that incorrect parameters were passed to the request.
Response body				In the returned ProblemDetails structure, the "detail" attribute should convey more information about the error.
	ProblemDetails	01	401 Unauthorized	It is used when the client did not submit credentials.
				In the returned ProblemDetails structure, the "detail" attribute should convey more information about the error.

ProblemDetails	1	403 Forbidden	The operation is not allowed given the current status of the resource. More information shall be provided in the "detail"
			More information shall be provided in the "detail" attribute of the "ProblemDetails" structure.
ProblemDetails	01	404 Not Found	It is used when a client provided a URI that cannot be mapped to a valid resource URI.
			In the returned ProblemDetails structure, the "detail" attribute should convey more information about the error.
ProblemDetails	01	406 Not Acceptable	It is used to indicate that the server cannot provide the any of the content formats supported by the client.
			In the returned ProblemDetails structure, the "detail" attribute should convey more information about the error.
ProblemDetails	01	429 Too Many	It is used when a rate limiter has triggered.
		Requests	In the returned ProblemDetails structure, the "detail" attribute should convey more information about the error.

7.11.3.2 PUT

Not applicable.

7.11.3.3 PATCH

Not applicable.

7.11.3.4 POST

The POST method is used to create a new subscription to zone notifications. Upon success, the response contains entity body describing the created subscription.

This method shall support the request and response data structures, and response codes, as specified in table 7.11.3.4-1.

Table 7.11.3.4-1: Data structures supported by the POST request/response on this resource

	Data type	Cardinality		Remarks			
	{NotificationSubs	1	The entity body	n the request contains data type of the specific UE			
Request body	cription}		location event subscription that is to be created, where the data type				
Request body			options are listed	options are listed below and defined in clauses 6.3.6 and 6.3.7:			
			 ZoneLo 	 ZoneLocationEventSubscription. 			
			 ZoneSt 	atusSubscription.			
	Data type	Cardinality	Response	Remarks			
			Codes				
	{NotificationSubs	1	201 Created	Indicates successful resource creation, where the			
	cription}			resource URI shall be returned in the HTTP			
				Location header field.			
Response				In the continue of Netffeeties Oak and the atmost			
body				In the returned NotificationSubscription structure,			
			the created subscription is described using the				
				appropriate data type from the list below and as			
				defined in clauses 6.3.6 and 6.3.7:			
				 ZoneLocationEventSubscription. 			
				 ZoneStatusSubscription. 			

	ProblemDetails	01	400 Bad Request	It is used to indicate that incorrect parameters were passed to the request.
				In the returned ProblemDetails structure, the "detail" attribute should convey more information about the error.
	ProblemDetails	01	401 Unauthorized	It is used when the client did not submit credentials.
				In the returned ProblemDetails structure, the "detail" attribute should convey more information about the error.
	ProblemDetails	1	403 Forbidden	The operation is not allowed given the current status of the resource.
				More information shall be provided in the "detail" attribute of the "ProblemDetails" structure.
	ProblemDetails	01	404 Not Found	It is used when a client provided a URI that cannot be mapped to a valid resource URI.
				In the returned ProblemDetails structure, the "detail" attribute should convey more information about the error.
	ProblemDetails	01	406 Not Acceptable	It is used to indicate that the server cannot provide the any of the content formats supported by the client.
				In the returned ProblemDetails structure, the "detail" attribute should convey more information about the error.
	ProblemDetails	01	415 Unsupported Media Type	It is used to indicate that the server or the client does not support the content type of the entity body.
				In the returned ProblemDetails structure, the "detail" attribute should convey more information about the error.
	ProblemDetails	01	422 Unprocessable Entity	It is used to indicate that the server understands the content type of the request entity and that the syntax of the request entity is correct but that the server is unable to process the contained instructions. This error condition can occur if an JSON request body is syntactically correct but semantically incorrect, for example if the target area for the request is considered too large. This error condition can also occur if the capabilities required by the request are not supported.
				In the returned ProblemDetails structure, the "detail" attribute should convey more information about the error.
	ProblemDetails	01	429 Too Many Requests	It is used when a rate limiter has triggered. In the returned ProblemDetails structure, the
				"detail" attribute should convey more information about the error.

7.11.3.5 DELETE

Not applicable.

7.12 Resource: individual zone_subscription

7.12.1 Description

This resource represents a subscription that the client has created to receive location event notifications.

7.12.2 Resource definition

Resource URI: {apiRoot}/location/v3/subscriptions/zones/{subscriptionId}

This resource shall support the resource URI variables defined in table 7.12.2-1.

Table 7.12.2-1: Resource URI variables for resource "individual zone_subscription"

Name	Definition
apiRoot	See clause 7.2.
	Refers to created subscription, where the Location API allocates a unique resource name for this subscription. The resource name can be also used to identify the resource.

7.12.3 Resource methods

7.12.3.1 GET

The GET method is used to retrieve information about this subscription. Upon success, the response contains entity body with the data type describing the subscription.

This method shall support the URI query parameters, request and response data structures, and response codes, as specified in tables 7.12.3.1-1 and 7.12.3.1-2.

Table 7.12.3.1-1: URI query parameters supported by the GET method on this resource

Name	Data type	Cardinality	Remarks
n/a			

Table 7.12.3.1-2: Data structures supported by the GET request/response on this resource

Request	Data type	Cardinality	Remarks		
body	n/a				
	Data type	Cardinality	Response Codes	Remarks	
	{NotificationSubscription}	1	200 OK	Upon success, a response body containing data type describing the specific zone subscription is returned. The allowed data types for subscriptions are defined in clauses 6.3.6 and 6.3.7: • ZoneLocationEventSubscription. • ZoneStatusSubscription.	
Response body	ProblemDetails	01	400 Bad Request	It is used to indicate that incorrect parameters were passed to the request. In the returned ProblemDetails structure, the "detail" attribute should convey more information about the error.	
	ProblemDetails	01	401 Unauthorized	It is used when the client did not submit credentials. In the returned ProblemDetails structure, the "detail" attribute should convey more information about the error.	

ProblemDetails	1	403 Forbidden	The operation is not allowed given the current status of the resource. More information shall be provided in the "detail" attribute of the "ProblemDetails"
ProblemDetails	01	404 Not Found	It is used when a client provided a URI that cannot be mapped to a valid resource URI. In the returned ProblemDetails structure, the "detail" attribute should convey more information about the error.
ProblemDetails	01	406 Not Acceptable	It is used to indicate that the server cannot provide the any of the content formats supported by the client. In the returned ProblemDetails structure, the "detail" attribute should convey more information about the error.
ProblemDetails	01	429 Too Many Requests	It is used when a rate limiter has triggered. In the returned ProblemDetails structure, the "detail" attribute should convey more information about the error.

7.12.3.2 PUT

The PUT method is used to update the existing subscription. PUT method in this case has "replace" semantics. Upon successful operation, the target resource is updated with new Data Type received within the message body of the PUT request.

This method shall support the URI query parameters, request and response data structures, and response codes, as specified in tables 7.12.3.2-1 and 7.12.3.2-2.

Table 7.12.3.2-1: URI query parameters supported by the PUT method on this resource

Name	Data type	Cardinality	Remarks
n/a			

Table 7.12.3.2-2: Data structures supported by the PUT request/response on this resource

	Data type	Cardinality		Remarks		
	{NotificationSubscription} 1		New NotificationSubscription is included as entity body of the			
Request			request. The allowed data types for subscriptions are defined			
body			in clauses 6.3.6 a			
				cationEventSubscription.		
			 ZoneSta 	atusSubscription.		
	Data type	Cardinality	Response	Remarks		
			Codes			
	{NotificationSubscription}	1	200 OK	Upon success, a response body containing		
				data type describing the updated		
				subscription is returned. The allowed data		
				types for subscriptions are defined in		
Response				clauses 6.3.6 and 6.3.7:		
body				 ZoneLocationEventSubscription. 		
body				 ZoneStatusSubscription. 		
	ProblemDetails	01	400 Bad	It is used to indicate that incorrect		
			Request	parameters were passed to the request.		
				In the returned ProblemDetails structure,		
				the "detail" attribute should convey more		
				information about the error.		

ProblemDetails	01	401 Unauthorized	It is used when the client did not submit credentials.
			In the returned ProblemDetails structure, the "detail" attribute should convey more information about the error.
ProblemDetails	1	403 Forbidden	The operation is not allowed given the current status of the resource.
			More information shall be provided in the "detail" attribute of the "ProblemDetails" structure.
ProblemDetails	01	404 Not Found	It is used when a client provided a URI that cannot be mapped to a valid resource URI.
			In the returned ProblemDetails structure, the "detail" attribute should convey more information about the error.
ProblemDetails	01	406 Not Acceptable	It is used to indicate that the server cannot provide the any of the content formats supported by the client.
			In the returned ProblemDetails structure, the "detail" attribute should convey more information about the error.
ProblemDetails	01	412 Precondition Failed	It is used when a condition has failed during conditional requests, e.g. when using Etags to avoid write conflicts when using PUT.
			In the returned ProblemDetails structure, the "detail" attribute should convey more information about the error.
ProblemDetails	01	422 Unprocessable Entity	It is used to indicate that the server understands the content type of the request entity and that the syntax of the request entity is correct but that the server is unable to process the contained instructions. This error condition can occur if an JSON request body is syntactically correct but semantically incorrect, for example if the target area for the request is considered too large. This error condition can also occur if the capabilities required by the request are not supported.
			In the returned ProblemDetails structure, the "detail" attribute should convey more information about the error.
ProblemDetails	01	429 Too Many Requests	It is used when a rate limiter has triggered.
			In the returned ProblemDetails structure, the "detail" attribute should convey more information about the error.

7.12.3.3 PATCH

Not applicable.

7.12.3.4 POST

Not applicable.

7.12.3.5 DELETE

The DELETE method is used to cancel the existing subscription. Cancellation can be made by deleting the resource that represents existing subscription.

This method shall support the URI query parameters, request and response data structures, and response codes, as specified in tables 7.12.3.5-1 and 7.12.3.5-2.

Table 7.12.3.5-1: URI query parameters supported by the DELETE method on this resource

Name	Data type	Cardinality	Remarks
n/a			

Table 7.12.3.5-2: Data structures supported by the DELETE request/response on this resource

Request	Data type	Cardinality		Remarks
body	n/a			
	Data type	Cardinality	Response Codes	Remarks
	n/a		204 No Content	Upon success, a response 204 No Content without any response body is returned.
	ProblemDetails	01	401 Unauthorized	It is used when the client did not submit credentials.
				In the returned ProblemDetails structure, the "detail" attribute should convey more information about the error.
	ProblemDetails	1	403 Forbidden	The operation is not allowed given the current status of the resource.
Response body				More information shall be provided in the "detail" attribute of the "ProblemDetails" structure.
	ProblemDetails	01	404 Not Found	It is used when a client provided a URI that cannot be mapped to a valid resource URI.
				In the returned ProblemDetails structure, the "detail" attribute should convey more information about the error.
	ProblemDetails	01	429 Too Many Requests	It is used when a rate limiter has triggered.
			1	In the returned ProblemDetails structure, the "detail" attribute should convey more information about the error.

7.13 Resource: distance

7.13.1 Description

This resource is queried to retrieve information about distance from a user to a location or between two users.

7.13.2 Resource definition

Resource URI: {apiRoot}/location/v3/queries/distance

This resource shall support the resource URI variables defined in table 7.13.2-1.

Table 7.13.2-1: Resource URI variables for resource "distance"

Name	Definition
apiRoot	See clause 7.2.

7.13.3 Resource methods

7.13.3.1 GET

The GET method is used to query information about distance from a user to a location or between two users.

This method shall support the URI query parameters, request and response data structures, and response codes, as specified in tables 7.13.3.1-1 and 7.13.3.1-2.

Table 7.13.3.1-1: URI query parameters supported by the GET method on this resource

Name	Data type	Cardinality	Remarks
address	Array (Uri)		One or two addresses of user to check. The second "address" parameter shall not be included when the distance between a user and a location is requested. The second "address" parameter shall be included when a location is not provided.
location	Point	01	Shall not be included when the distance between two terminals is requested.

Table 7.13.3.1-2: Data structures supported by the GET request/response on this resource

Poguest hade	Data type	Cardinality		Remarks
Request body	n/a			
	Data type	Cardinality	Response Codes	Remarks
	TerminalDistance	1	200 OK	Upon success, a response body containing the list of distance information is returned.
	ProblemDetails	01	400 Bad Request	It is used to indicate that incorrect parameters were passed to the request.
				In the returned ProblemDetails structure, the "detail" attribute should convey more information about the error.
	ProblemDetails	01	401 Unauthorized	It is used when the client did not submit credentials.
				In the returned ProblemDetails structure, the "detail" attribute should convey more information about the error.
	ProblemDetails	1	403 Forbidden	The operation is not allowed given the current status of the resource.
Response body				More information shall be provided in the "detail" attribute of the "ProblemDetails" structure.
	ProblemDetails	01	404 Not Found	It is used when a client provided a URI that cannot be mapped to a valid resource URI.
				In the returned ProblemDetails structure, the "detail" attribute should convey more information about the error.
	ProblemDetails	01	406 Not Acceptable	It is used to indicate that the server cannot provide the any of the content formats supported by the client.
				In the returned ProblemDetails structure, the "detail" attribute should convey more information about the error.
	ProblemDetails	01	429 Too Many	It is used when a rate limiter has triggered.
			Requests	In the returned ProblemDetails structure, the "detail" attribute should convey more information about the error.

7.13.3.2 PUT

Not applicable.

7.13.3.3 PATCH

Not applicable.

7.13.3.4 POST

Not applicable.

7.13.3.5 DELETE

Not applicable.

7.14 Resource: distance_subscriptions

7.14.1 Description

This resource contains various resources related to subscriptions for notifications related to distance changing.

7.14.2 Resource definition

Resource URI: {apiRoot}/location/v3/subscriptions/distance

This resource shall support the resource URI variables defined in table 7.14.2-1.

Table 7.14.2-1: Resource URI variables for resource "distance_subscriptions"

Name	Definition
apiRoot	See clause 7.2.

7.14.3 Resource methods

7.14.3.1 GET

The GET method is used to request information about the subscriptions for this requestor. Upon success, the response contains entity body with the list of links to the subscriptions that are present for the requestor.

This method shall support the URI query parameters, request and response data structures, and response codes, as specified in tables 7.14.3.1-1 and 7.14.3.1-2.

Table 7.14.3.1-1: URI query parameters supported by the GET method on this resource

	Name	Data type	Cardinality	Remarks
n/a				

Table 7.14.3.1-2: Data structures supported by the GET request/response on this resource

Poguest hed:	Data type	Cardinality		Remarks
Request body	n/a			
	Data type	Cardinality	Response Codes	Remarks
	NotificationSubs criptionList	1	200 OK	Upon success, a response body containing the list of links to requestor's subscriptions is returned.
	ProblemDetails	01	400 Bad Request	It is used to indicate that incorrect parameters were passed to the request.
				In the returned ProblemDetails structure, the "detail" attribute should convey more information about the error.
	ProblemDetails	01	401 Unauthorized	It is used when the client did not submit credentials.
				In the returned ProblemDetails structure, the "detail" attribute should convey more information about the error.
	ProblemDetails	1	403 Forbidden	The operation is not allowed given the current status of the resource.
Response body				More information shall be provided in the "detail" attribute of the "ProblemDetails" structure.
	ProblemDetails	01	404 Not Found	It is used when a client provided a URI that cannot be mapped to a valid resource URI.
				In the returned ProblemDetails structure, the "detail" attribute should convey more information about the error.
	ProblemDetails	01	406 Not Acceptable	It is used to indicate that the server cannot provide the any of the content formats supported by the client.
				In the returned ProblemDetails structure, the "detail" attribute should convey more information about the error.
	ProblemDetails	01	429 Too Many	It is used when a rate limiter has triggered.
			Requests	In the returned ProblemDetails structure, the "detail" attribute should convey more information about the error.

7.14.3.2 PUT

Not applicable.

7.14.3.3 PATCH

Not applicable.

7.14.3.4 POST

The POST method is used to create a new subscription to user distance notifications. Upon success, the response contains entity body describing the created subscription.

This method shall support the request and response data structures, and response codes, as specified in table 7.14.3.4-1.

Table 7.14.3.4-1: Data structures supported by the POST request/response on this resource

	Data type	Cardinality		Remarks
	{NotificationSubs	1		in the request contains data type of the user
Request body	cription}		distance subscri	iption that is to be created, where the data type
				d below and defined in clause 6.3.9:
			stanceSubscription.	
	Data type	Cardinality	Response Codes	Remarks
	{NotificationSubs cription}	1	201 Created	Indicates successful resource creation, where the resource URI shall be returned in the HTTP Location header field.
				In the returned NotificationSubscription structure, the created subscription is described using the appropriate data type from the list below and as defined in clause 6.3.9: • UserDistanceSubscription.
	ProblemDetails	01	400 Bad Request	It is used to indicate that incorrect parameters were passed to the request.
				In the returned ProblemDetails structure, the "detail" attribute should convey more information about the error.
	ProblemDetails	01	401 Unauthorized	It is used when the client did not submit credentials.
				In the returned ProblemDetails structure, the "detail" attribute should convey more information about the error.
Response body	ProblemDetails	1	403 Forbidden	The operation is not allowed given the current status of the resource.
				More information shall be provided in the "detail" attribute of the "ProblemDetails" structure.
	ProblemDetails	01	404 Not Found	It is used when a client provided a URI that cannot be mapped to a valid resource URI.
				In the returned ProblemDetails structure, the "detail" attribute should convey more information about the error.
	ProblemDetails	01	406 Not Acceptable	It is used to indicate that the server cannot provide the any of the content formats supported by the client.
				In the returned ProblemDetails structure, the "detail" attribute should convey more information about the error.
	ProblemDetails	01	415 Unsupported Media Type	It is used to indicate that the server or the client does not support the content type of the entity body.
				In the returned ProblemDetails structure, the "detail" attribute should convey more information about the error.

	ProblemDetails	01	422	It is used to indicate that the server understands
			Unprocessable	the content type of the request entity and that the
			Entity	syntax of the request entity is correct but that the
				server is unable to process the contained
				instructions. This error condition can occur if an
				JSON request body is syntactically correct but
				semantically incorrect, for example if the target
				area for the request is considered too large. This
				error condition can also occur if the capabilities
				required by the request are not supported.
				In the returned ProblemDetails structure, the
				"detail" attribute should convey more information
-				about the error.
	ProblemDetails	01		It is used when a rate limiter has triggered.
			Requests	
				In the returned ProblemDetails structure, the
				"detail" attribute should convey more information
				about the error.

7.14.3.5 DELETE

Not applicable.

7.15 Resource: individual distance_subscription

7.15.1 Description

This resource represents a subscription that the client has created to receive distance event notifications.

7.15.2 Resource definition

Resource URI: {apiRoot}/location/v3/subscriptions/distance/{subscriptionId}

This resource shall support the resource URI variables defined in table 7.15.2-1.

Table 7.15.2-1: Resource URI variables for resource "individual distance_subscription"

Name	Definition
apiRoot	See clause 7.2.
subscriptionId	Refers to created subscription, where the Location API allocates a unique resource name for this
	subscription. The resource name can be also used to identify the resource.

7.15.3 Resource methods

7.15.3.1 GET

The GET method is used to retrieve information about this subscription. Upon success, the response contains entity body with the data type describing the subscription.

This method shall support the URI query parameters, request and response data structures, and response codes, as specified in tables 7.15.3.1-1 and 7.15.3.1-2.

Table 7.15.3.1-1: URI query parameters supported by the GET method on this resource

Name	Data type	Cardinality	Remarks
n/a			

Table 7.15.3.1-2: Data structures supported by the GET request/response on this resource

Request				Remarks
body	n/a			
	Data type	Cardinality	Response Codes	Remarks
	{NotificationSubscription}	1	200 OK	Upon success, a response body containing data type describing the specific distance event subscription is returned. The allowed data types for subscriptions are defined in clause 6.3.9: • UserDistanceSubscription.
	ProblemDetails	01	400 Bad Request	It is used to indicate that incorrect parameters were passed to the request. In the returned ProblemDetails structure, the "detail" attribute should convey more
				information about the error.
	ProblemDetails	01	401 Unauthorized	It is used when the client did not submit credentials.
				In the returned ProblemDetails structure, the "detail" attribute should convey more information about the error.
Response body	ProblemDetails	1	403 Forbidden	The operation is not allowed given the current status of the resource. More information shall be provided in the "detail" attribute of the "ProblemDetails" structure.
	ProblemDetails	01	404 Not Found	It is used when a client provided a URI that cannot be mapped to a valid resource URI. In the returned ProblemDetails structure, the "detail" attribute should convey more information about the error.
	ProblemDetails	01	406 Not Acceptable	It is used to indicate that the server cannot provide the any of the content formats supported by the client. In the returned ProblemDetails structure, the "detail" attribute should convey more
				information about the error.
	ProblemDetails	01	429 Too Many Requests	It is used when a rate limiter has triggered.
			·	In the returned ProblemDetails structure, the "detail" attribute should convey more information about the error.

7.15.3.2 PUT

The PUT method is used to update the existing subscription. PUT method in this case has "replace" semantics. Upon successful operation, the target resource is updated with new Data Type received within the message body of the PUT request.

This method shall support the URI query parameters, request and response data structures, and response codes, as specified in tables 7.15.3.2-1 and 7.15.3.2-2.

Table 7.15.3.2-1: URI query parameters supported by the PUT method on this resource

Name	Data type	Cardinality	Remarks
n/a			

Table 7.15.3.2-2: Data structures supported by the PUT request/response on this resource

	Data type	Cardinality		Remarks	
Request body	{NotificationSubscription}	1	New NotificationSubscription is included as entity body of the request. The allowed data types for subscriptions are defined in clause 6.3.9: • UserDistanceSubscription.		
	Data type	Cardinality	Response Codes	Remarks	
	{NotificationSubscription}	1	200 OK	Upon success, a response body containing data type describing the updated subscription is returned. The allowed data types for subscriptions are defined in clause 6.3.9: • UserDistanceSubscription.	
	ProblemDetails	01	400 Bad Request	It is used to indicate that incorrect parameters were passed to the request. In the returned ProblemDetails structure, the "detail" attribute should convey more	
	ProblemDetails	01	401 Unauthorized	information about the error. It is used when the client did not submit credentials.	
				In the returned ProblemDetails structure, the "detail" attribute should convey more information about the error.	
Response body	ProblemDetails	1	403 Forbidden	The operation is not allowed given the current status of the resource. More information shall be provided in the "detail" attribute of the "ProblemDetails" structure.	
	ProblemDetails	01	404 Not Found	It is used when a client provided a URI that cannot be mapped to a valid resource URI. In the returned ProblemDetails structure, the "detail" attribute should convey more information about the error.	
	ProblemDetails	01	406 Not Acceptable	It is used to indicate that the server cannot provide the any of the content formats supported by the client. In the returned ProblemDetails structure, the "detail" attribute should convey more information about the error.	
	ProblemDetails	01	412 Precondition Failed	It is used when a condition has failed during conditional requests, e.g. when using Etags to avoid write conflicts when using PUT. In the returned ProblemDetails structure, the "detail" attribute should convey more information about the error.	

ProblemDetails	01	422 Unprocessable Entity	It is used to indicate that the server understands the content type of the request entity and that the syntax of the request entity is correct but that the server is unable to process the contained instructions. This error condition can occur if a JSON request body is syntactically correct but semantically incorrect, for example if the target area for the request is considered too large. This error condition can also occur if the capabilities required by the request are not supported. In the returned ProblemDetails structure, the "detail" attribute should convey more information about the error.
ProblemDetails	01	429 Too Many	information about the error. It is used when a rate limiter has triggered.
		Requests	In the returned ProblemDetails structure, the "detail" attribute should convey more
			information about the error.

7.15.3.3 PATCH

Not applicable.

7.15.3.4 POST

Not applicable.

7.15.3.5 DELETE

The DELETE method is used to cancel the existing subscription. Cancellation can be made by deleting the resource that represents existing subscription.

This method shall support the URI query parameters, request and response data structures, and response codes, as specified in tables 7.15.3.5-1 and 7.15.3.5-2.

Table 7.15.3.5-1: URI query parameters supported by the DELETE method on this resource

Name	Data type	Cardinality	Remarks
n/a			

Table 7.15.3.5-2: Data structures supported by the DELETE request/response on this resource

Request	Data type	Cardinality	Remarks		
body	n/a				
	Data type	Cardinality	Response Codes	Remarks	
	n/a		204 No Content	Upon success, a response 204 No Content without any response body is returned.	
	ProblemDetails	01	401 Unauthorized	It is used when the client did not submit credentials.	
				In the returned ProblemDetails structure, the "detail" attribute should convey more information about the error.	
	ProblemDetails	1	403 Forbidden	The operation is not allowed given the current status of the resource.	
Response body				More information shall be provided in the "detail" attribute of the "ProblemDetails" structure.	
	ProblemDetails	01	404 Not Found	It is used when a client provided a URI that cannot be mapped to a valid resource URI.	
				In the returned ProblemDetails structure, the "detail" attribute should convey more information about the error.	
	ProblemDetails	01	429 Too Many Requests	It is used when a rate limiter has triggered.	
				In the returned ProblemDetails structure, the "detail" attribute should convey more information about the error.	

7.16 Resource: area_subscriptions

7.16.1 Description

This resource contains various resources related to subscriptions for notifications related to location events.

7.16.2 Resource definition

Resource URI: {apiRoot}/location/v3/subscriptions/area

This resource shall support the resource URI variables defined in table 7.16.2-1.

Table 7.16.2-1: Resource URI variables for resource "area_subscriptions"

Name	Definition
apiRoot	See clause 7.2.

7.16.3 Resource methods

7.16.3.1 GET

The GET method is used to request information about the subscriptions for this requestor. Upon success, the response contains entity body with the list of links to the subscriptions that are present for the requestor.

This method shall support the URI query parameters, request and response data structures, and response codes, as specified in tables 7.16.3.1-1 and 7.16.3.1-2.

Table 7.16.3.1-1: URI query parameters supported by the GET method on this resource

Name	Data type	Cardinality	Remarks
subscription_type	String	01	Query parameter to filter on a specific subscription type. Permitted values:
			event.

Table 7.16.3.1-2: Data structures supported by the GET request/response on this resource

Request body	Data type	Cardinality		Remarks
Request body	n/a			
	Data type	Cardinality	Response Codes	Remarks
	NotificationSubs criptionList	1	200 OK	Upon success, a response body containing the list of links to requestor's subscriptions is returned.
	ProblemDetails	01	400 Bad Request	It is used to indicate that incorrect parameters were passed to the request.
				In the returned ProblemDetails structure, the "detail" attribute should convey more information about the error.
	ProblemDetails	01	401 Unauthorized	It is used when the client did not submit credentials.
				In the returned ProblemDetails structure, the "detail" attribute should convey more information about the error.
_	ProblemDetails	1	403 Forbidden	The operation is not allowed given the current status of the resource.
Response body				More information shall be provided in the "detail" attribute of the "ProblemDetails" structure.
	ProblemDetails	01	404 Not Found	It is used when a client provided a URI that cannot be mapped to a valid resource URI.
				In the returned ProblemDetails structure, the "detail" attribute should convey more information about the error.
	ProblemDetails	01	406 Not Acceptable	It is used to indicate that the server cannot provide the any of the content formats supported by the client.
				In the returned ProblemDetails structure, the "detail" attribute should convey more information about the error.
	ProblemDetails	01	429 Too Many	It is used when a rate limiter has triggered.
			Requests	In the returned ProblemDetails structure, the "detail" attribute should convey more information about the error.

7.16.3.2 PUT

Not applicable.

7.16.3.3 PATCH

Not applicable.

7.16.3.4 POST

The POST method is used to create a new subscription to area notifications. Upon success, the response contains entity body describing the created subscription.

This method shall support the request and response data structures, and response codes, as specified in table 7.16.3.4-1.

Table 7.16.3.4-1: Data structures supported by the POST request/response on this resource

	Data type	Cardinality		Remarks	
	{NotificationSubs	1	The entity body	in the request contains data type of the specific UE	
Request body	cription}		location event subscription that is to be created, where the data typ		
				d below and defined in clause 6.3.8:	
				eaSubscription.	
	Data type	Cardinality	Response Codes	Remarks	
	{NotificationSubs cription}	1	201 Created	Indicates successful resource creation, where the resource URI shall be returned in the HTTP Location header field.	
				In the returned NotificationSubscription structure, the created subscription is described using the appropriate data type from the list below and as defined in clause 6.3.8: • UserAreaSubscription.	
	ProblemDetails	01	400 Bad Request	It is used to indicate that incorrect parameters were passed to the request.	
				In the returned ProblemDetails structure, the "detail" attribute should convey more information about the error.	
	ProblemDetails	01	401 Unauthorized	It is used when the client did not submit credentials.	
				In the returned ProblemDetails structure, the "detail" attribute should convey more information about the error.	
Response body	ProblemDetails	1	403 Forbidden	The operation is not allowed given the current status of the resource. More information shall be provided in the "detail"	
	ProblemDetails	01	404 Not Found	attribute of the "ProblemDetails" structure. It is used when a client provided a URI that cannot be mapped to a valid resource URI.	
				In the returned ProblemDetails structure, the "detail" attribute should convey more information about the error.	
	ProblemDetails	01	406 Not Acceptable	It is used to indicate that the server cannot provide the any of the content formats supported by the client.	
				In the returned ProblemDetails structure, the "detail" attribute should convey more information about the error.	
	ProblemDetails	01	415 Unsupported Media Type	It is used to indicate that the server or the client does not support the content type of the entity body.	
				In the returned ProblemDetails structure, the "detail" attribute should convey more information about the error.	

ProblemDetails	01	422	It is used to indicate that the server understands
		Unprocessable	the content type of the request entity and that the
		Entity	syntax of the request entity is correct but that the
			server is unable to process the contained
			instructions. This error condition can occur if an
			JSON request body is syntactically correct but
			semantically incorrect, for example if the target
			area for the request is considered too large. This
			error condition can also occur if the capabilities
			required by the request are not supported.
			In the returned ProblemDetails structure, the
			"detail" attribute should convey more information
			about the error.
ProblemDetails		•	It is used when a rate limiter has triggered.
		Requests	
			In the returned ProblemDetails structure, the
			"detail" attribute should convey more information
			about the error.

7.16.3.5 DELETE

Not applicable.

7.17 Resource: individual area_subscription

7.17.1 Description

This resource represents a subscription that the client has created to receive location event notifications.

7.17.2 Resource definition

Resource URI: {apiRoot}/location/v3/subscriptions/area/{subscriptionId}

This resource shall support the resource URI variables defined in table 7.17.2-1.

Table 7.17.2-1: Resource URI variables for resource "individual area_subscription"

Name	Definition
apiRoot	See clause 7.2.
subscriptionId	Refers to created subscription, where the Location API allocates a unique resource name for this
	subscription. The resource name can be also used to identify the resource.

7.17.3 Resource methods

7.17.3.1 GET

The GET method is used to retrieve information about this subscription. Upon success, the response contains entity body with the data type describing the subscription.

This method shall support the URI query parameters, request and response data structures, and response codes, as specified in tables 7.17.3.1-1 and 7.17.3.1-2.

Table 7.17.3.1-1: URI query parameters supported by the GET method on this resource

Name	Data type	Cardinality	Remarks
n/a			

Table 7.17.3.1-2: Data structures supported by the GET request/response on this resource

Request	Data type	Cardinality		Remarks
body	n/a			
	Data type	Cardinality	Response Codes	Remarks
	{NotificationSubscription}	1	200 OK	Upon success, a response body containing data type describing the specific zone subscription is returned. The allowed data types for subscriptions are defined in clause 6.3.8: • UserAreaSubscription.
	ProblemDetails	01	400 Bad Request	It is used to indicate that incorrect parameters were passed to the request. In the returned ProblemDetails structure, the "detail" attribute should convey more
	ProblemDetails	01	401 Unauthorized	information about the error. It is used when the client did not submit credentials. In the returned ProblemDetails structure, the "detail" attribute should convey more
Response body	ProblemDetails	1	403 Forbidden	information about the error. The operation is not allowed given the current status of the resource. More information shall be provided in the "detail" attribute of the "ProblemDetails" structure.
	ProblemDetails	01	404 Not Found	It is used when a client provided a URI that cannot be mapped to a valid resource URI. In the returned ProblemDetails structure, the "detail" attribute should convey more information about the error.
	ProblemDetails	01	406 Not Acceptable	It is used to indicate that the server cannot provide the any of the content formats supported by the client. In the returned ProblemDetails structure, the "detail" attribute should convey more information about the error.
	ProblemDetails	01	429 Too Many Requests	It is used when a rate limiter has triggered. In the returned ProblemDetails structure, the "detail" attribute should convey more information about the error.

7.17.3.2 PUT

The PUT method is used to update the existing subscription. PUT method in this case has "replace" semantics. Upon successful operation, the target resource is updated with new Data Type received within the message body of the PUT request.

This method shall support the URI query parameters, request and response data structures, and response codes, as specified in tables 7.17.3.2-1 and 7.17.3.2-2.

Table 7.17.3.2-1: URI query parameters supported by the PUT method on this resource

Name	Data type	Cardinality	Remarks
n/a			

Table 7.17.3.2-2: Data structures supported by the PUT request/response on this resource

	Data type	Cardinality		Remarks
Request body	{NotificationSubscription}	1	New NotificationSubscription is included as entity body of the request. The allowed data types for subscriptions are defined in clause 6.3.8: • UserAreaSubscription.	
	Data type	Cardinality	Response Codes	Remarks
	{NotificationSubscription}	1	200 OK	Upon success, a response body containing data type describing the updated subscription is returned. The allowed data types for subscriptions are defined in clause 6.3.8: • UserAreaSubscription.
	ProblemDetails	01	400 Bad Request	It is used to indicate that incorrect parameters were passed to the request. In the returned ProblemDetails structure, the "detail" attribute should convey more
	ProblemDetails	01	401 Unauthorized	information about the error. It is used when the client did not submit credentials.
				In the returned ProblemDetails structure, the "detail" attribute should convey more information about the error.
Response body	ProblemDetails	1	403 Forbidden	The operation is not allowed given the current status of the resource. More information shall be provided in the "detail" attribute of the "ProblemDetails" structure.
	ProblemDetails	01	404 Not Found	It is used when a client provided a URI that cannot be mapped to a valid resource URI. In the returned ProblemDetails structure, the "detail" attribute should convey more information about the error.
	ProblemDetails	01	406 Not Acceptable	It is used to indicate that the server cannot provide the any of the content formats supported by the client. In the returned ProblemDetails structure, the "detail" attribute should convey more information about the error.
	ProblemDetails	01	412 Precondition Failed	It is used when a condition has failed during conditional requests, e.g. when using Etags to avoid write conflicts when using PUT. In the returned ProblemDetails structure, the "detail" attribute should convey more information about the error.

ProblemDetails	01	422 Unprocessable Entity	It is used to indicate that the server understands the content type of the request entity and that the syntax of the request entity is correct but that the server is unable to process the contained instructions. This error condition can occur if an JSON request body is syntactically correct but semantically incorrect, for example if the target area for the request is considered too large. This error condition can also occur if the capabilities required by the request are not supported. In the returned ProblemDetails structure,
			In the returned ProblemDetails structure, the "detail" attribute should convey more information about the error.
ProblemDetails	01	429 Too Many Requests	It is used when a rate limiter has triggered.
		·	In the returned ProblemDetails structure, the "detail" attribute should convey more information about the error.

7.17.3.3 PATCH

Not applicable.

7.17.3.4 POST

Not applicable.

7.17.3.5 DELETE

The DELETE method is used to cancel the existing subscription. Cancellation can be made by deleting the resource that represents existing subscription.

This method shall support the URI query parameters, request and response data structures, and response codes, as specified in tables 7.17.3.5-1 and 7.17.3.5-2.

Table 7.17.3.5-1: URI query parameters supported by the DELETE method on this resource

Name	Data type	Cardinality	Remarks
n/a			

Table 7.17.3.5-2: Data structures supported by the DELETE request/response on this resource

Request	Data type	Cardinality	Remarks		
body	n/a				
	Data type	Cardinality	Response Codes	Remarks	
	n/a		204 No Content	Upon success, a response 204 No Content without any response body is returned.	
	ProblemDetails	01	401 Unauthorized	It is used when the client did not submit credentials.	
				In the returned ProblemDetails structure, the "detail" attribute should convey more information about the error.	
	ProblemDetails	1	403 Forbidden	The operation is not allowed given the current status of the resource.	
Response body				More information shall be provided in the "detail" attribute of the "ProblemDetails" structure.	
	ProblemDetails	01	404 Not Found	It is used when a client provided a URI that cannot be mapped to a valid resource URI.	
				In the returned ProblemDetails structure, the "detail" attribute should convey more information about the error.	
	ProblemDetails	01	429 Too Many Requests	It is used when a rate limiter has triggered.	
			·	In the returned ProblemDetails structure, the "detail" attribute should convey more information about the error.	

Annex A (informative): Complementary material for API utilization

To complement the definitions for each method and resource defined in the interface clauses of the present document, ETSI MEC ISG is providing for the Location API a supplementary description file compliant to the OpenAPI Specification [i.3].

In case of discrepancies between the supplementary description file and the related data structure definitions in the present document, the data structure definitions take precedence.

The supplementary description file, relating to the present document, is located at https://forge.etsi.org/rep/gitweb.cgi/MEC.GS 013.git.

Annex B (informative): Examples for the usage of Location API

B.1 Examples for UE Location Lookup

B.1.1 Example: Retrieve UE location by the address of a user

In this example, the client issues a request to fetch the user location of a certain user identified by its IP address.

Request

```
GET /exampleAPI/location/v3/queries/users?address=acr%3A10.0.0.1 HTTP/1.1
Host: example.com
Accept: application/json
Response
HTTP/1.1 200 OK
Date: Sun, 01 Jan 2017 00:38:59 GMT
Content-Type: application/json
Content-Length: nnnn
{"userList": {
  "user": [
     "address": "acr:10.0.0.1"
     "zoneId": "zone01",
     "resourceURL":
"http://example.com/exampleAPI/location/v3/queries/users?address=acr%3A10.0.0.1",
     "timeStamp": {
           "seconds": 1483231138,
           "nanoSeconds": 0
  "locationInfo": {
       "latitude": 80.123,
       "longitude": 70.123,
       "altitude": 10.0,
       "accuracy": 0
}}
 "resourceURL": "http://example.com/exampleAPI/location/v3/queries/users?address=acr%3A10.0.0.1"
```

B.1.2 Example: Retrieve UE Location for the users in a zone

In this example, the client issues a request to retrieve a list of all the users connected to all the access points associated to the zone specified in the request.

```
"zoneId": "zone01",
                   "resourceURL":
"http://example.com/exampleAPI/location/v3/queries/users?address=acr \$3A10.0.0.1", and the sum of the sum of
                   "timeStamp": {
                                      "seconds": 1483231138,
                                       "nanoSeconds": 0
            }},
                   "address": "acr:10.0.0.2"
                   "zoneId": "zone01",
                   "resourceURL":
"http://example.com/exampleAPI/location/v3/queries/users?address=acr%3A10.0.0.2",
                   "timeStamp": {
                                       "seconds": 1483231138,
                                      "nanoSeconds": 0
            }},
                   "address": "acr:10.0.0.3"
                   "zoneId": "zone01",
                   "resourceURL":
"http://example.com/exampleAPI/location/v3/queries/users?address=acr%3A10.0.0.3",
                   "timeStamp": {
                                      "seconds": 1483231138,
                                      "nanoSeconds": 0
            }}
    "resourceURL": "http ://example.com/exampleAPI/location/v3/queries/users?zoneId=zone01"
```

B.2 Examples for UE Location Subscribe

B.2.1 Example: create a UE Location event subscription

In this example, the client issues a request to create a UE Location event subscription for a certain user identified by its IP address. The subscription is meant to receive a notification about the "ENTERING_AREA_EVENT" user event, i.e. when the requested UE enters an area which is comprised of one or more access points. If no "locationEventCriteria" is included in the request, then the subscription is created for all the events. If no "accessPointList" is included in the request, then the subscription is created for all the events happed at all the access points.

```
POST /exampleAPI/location/v3/subscriptions/users HTTP/1.1
Content-Type: application/json
Content-Length: nnnn
Accept: application/json
Host: example.com
{"userLocationEventSubscription": {
  "subscriptionType": "UserLocationEventSubscription",
  "clientCorrelator": "0123"
  "callbackReference": "http://clientApp.example.com/location_notifications/123456",
  "address": "acr:10.0.0.1"
  "locationEventCriteria": ["ENTERING_AREA_EVENT"]
}}
Response
HTTP/1.1 201 Created
Content-Type: application/json
Location : http ://example.com/exampleAPI/location/v3/subscriptions/users/subscription123
Content-Length: nnnn
Date: Sun, 01 Jan 2017 00:38:59 GMT
{ "userLocationEventSubscription": {
  "subscriptionType": "UserLocationEventSubscription",
  "clientCorrelator": "0123",
```

B.2.2 Example: client notification about UE entering an area

In this example, the client receives a notification of a location change of the requested UE, identified by its IP address. The notification relates to the "ENTERING_AREA_EVENT" user event, i.e. when the requested UE enters one access point.

Request

```
POST /location_notifications/123456 HTTP/1.1
Content-Type : application/json
Content-Length: nnnn
Accept: application/json
Host: clientApp.example.com
 { "userLocationEventNotification": {
         "notificationType": "UserLocationEventNotification",
         "timeStamp": {
                                                     "seconds": 1483231138,
                                                     "nanoSeconds": 0},
         "address": "acr:10.0.0.1",
          "userLocationEvent": "ENTERING_AREA_EVENT",
         "zoneId" : "zone01",
          "_links" : {
                                                     "subscription" :
"http ://example.com/exampleAPI/location/v3/subscriptions/users/subscription123" in the conformal confor
```

Response

```
HTTP/1.1 204 No Content
Date: Sun, 01 Jan 2017 00:38:59 GMT
```

B.2.3 Example: create a UE Location periodic subscription

In this example, the client issues a request to create a UE Location subscription for a certain UE. The client expects to receive periodic notifications about the location of the specified UE at the time interval specified in the request.

```
HTTP/1.1 201 Created
Content-Type : application/json
Location : http ://example.com/exampleAPI/location/v3/subscriptions/users/subscription123
Content-Length: nnnn
Date: Sun, 01 Jan 2017 00:38:59 GMT
{"userLocationPeriodicSubscription": {
  "subscriptionType": "UserLocationPeriodicSubscription",
  "address": "acr:10.0.0.1",
  "callbackReference": "http://clientApp.example.com/location_notifications/123456",
  "clientCorrelator": "0123",
  "_links": {
        "self": "http://example.com/exampleAPI/location/v3/subscriptions/users/subscription123"
  "periodicEventInfo": {
                "reportingAmount": 10,
                "reportingInterval": 100
}}
```

B.2.4 Example: client notification about UE location in a fixed interval

Request

```
POST /location_notifications/123456 HTTP/1.1
Content-Type : application/json
Content-Length : nnnn
Accept : application/json
Host : clientApp.example.com
{"userLocationPeriodicNotification" : {
 "notificationType" : "UserLocationPeriodicNotification",
 "timeStamp" : {
           "seconds" : 1483231138,
           "nanoSeconds" : 0},
 "address": "acr:10.0.0.1",
 "result": "SUCCESS",
 "zoneId": "zone01",
  "locationInfo" : {
    "latitude" : 80.123,
       "longitude": 70.123,
       "altitude": 10.0,
       "accuracy": 0
  "_links": {
           "subscription":
"http://example.com/exampleAPI/location/v3/subscriptions/users/subscription123"
}}}
```

Response

```
HTTP/1.1 204 No Content
Date: Sun, 01 Jan 2017 00:38:59 GMT
```

B.3 Examples for Zone List Lookup and Access Point List Lookup

B.3.1 Example: Retrieve zone list

In this example, the client issues a request to fetch all information about zones related to the MEC system. After that, the client might enquire about user information or subscribe to user location by zone Id. How to define the relationship between the zones and the MEC system is out of the scope of the present document.

Request

```
GET /exampleAPI/location/v3/queries/zones HTTP/1.1
Host: example.com
Accept: application/json
Response
HTTP/1.1 200 OK
Date: Sun, 01 Jan 2017 00:38:59 GMT
Content-Type : application/json
Content-Length : nnnn
{"zoneList" : {
   "zone" :
      "zoneId" : "zone01",
      "numberOfAccessPoints" : 3,
      "numberOfUnserviceableAccessPoints" : 1,
      "numberOfUsers" : 10,
      "resourceURL" : "http ://example.com/exampleAPI/location/v3/queries/zones/zone01"
       },
      "zoneId" : "zone02",
      "numberOfAccessPoints" : 12,
      "numberOfUnserviceableAccessPoints" : 0,
      "numberOfUsers" : 36,
      "resourceURL" : "http ://example.com/exampleAPI/location/v3/queries/zones/zone02"
        "resourceURL" : "http ://example.com/exampleAPI/location/v3/queries/zones "
}
```

B.3.2 Example: Retrieve Access Point List

In this example, the client issues a request to fetch all information about access points related to the zone. How to define the relationship between the zone and the access points is out of the scope of the present document.

```
GET /exampleAPI/location/v3/queries/zones/zone01/accessPoints HTTP/1.1
Host: example.com
Accept: application/json
Response
HTTP/1.1 200 OK
Date: Sun, 01 Jan 2017 00:38:59 GMT
Content-Type : application/json
Content-Length : nnnn
\{\verb"accessPointList" : \{
   "zoneId" : "zone01",
   "accessPoint" : [
          "accessPointId" : "ap01",
"locationInfo" : {
                    "latitude" : 90.123,
                    "longitude" : 80.123,
"accuracy" : 0
                 },
                 "connectionType": "5G NR",
"operationStatus": "Serviceable",
                 "numberOfUsers": 5,
                  "resourceURL": "http://example.com/exampleAPI/location/v3/queries/zones/zone01/accessP
         oints/ap01"
          "accessPointId" : "ap02",
          "locationInfo" : {
                    "latitude" : 93.123,
                    "longitude" : 83.123,
"accuracy" : 3
```

```
},
    "connectionType": "5G NR",
    "operationStatus": "Serviceable",
    "numberOfUsers": 20,
    "resourceURL":"http://example.com/exampleAPI/location/v3/queries/zones/zone01/accessPoints/ap02"
}
],
    "resourceURL":"http://example.com/exampleAPI/location/v3/queries/zones/zone01/accessPoints
```

B.4 Examples for Zone Location Event Subscribe and Zone Status Subscribe

B.4.1 Example: create a zone location subscription

In this example, the client issues a request to create a zone location event subscription for a zone. The subscription is meant to receive a notification about the "ENTERING_AREA_EVENT" user event, i.e. when any UE enters this zone. If no user event is included in the request, then the subscription is created for all the events.

Request

```
POST /exampleAPI/location/v3/subscriptions/zones HTTP/1.1
Content-Type : application/json
Content-Length : nnnn
Accept : application/json
Host : example.com
{"zoneLocationEventSubscription" : {
    "subscriptionType" : "ZoneLocationEventSubscription", "clientCorrelator" : "0123",
    "callbackReference" : "http://clientApp.example.com/location_notifications/123456",
    "zoneId": "zone01",
    "locationEventCriteria": ["ENTERING_AREA_EVENT"]
}}
Response
HTTP/1.1 201 Created
Content-Type: application/json
Location: http://example.com/exampleAPI/location/v3/subscriptions/zones/subscription123
Content-Length: nnnn
Date: Sun, 01 Jan 2017 00:38:59 GMT
{ "zoneLocationEventSubscription": {
    "subscriptionType": "ZoneLocationEventSubscription",
    "clientCorrelator": "0123",
    "_links": {
    "self": "http://example.com/exampleAPI/location/v3/subscriptions/zones/subscription123"},
    "callbackReference": "http://clientApp.example.com/location_notifications/123456",
    "zoneId": "zone01",
    "locationEventCriteria": ["ENTERING_AREA_EVENT"]
```

B.4.2 Example: client notification about UE entering the zone

In this example, the client receives a notification about a certain UE enters the zone subscribed by the client. The notification relates to the "ENTERING_AREA_EVENT" user event.

```
POST /location_notifications/123456 HTTP/1.1
Content-Type : application/json
Content-Length : nnnn
Accept : application/json
Host : clientApp.example.com
```

```
HTTP/1.1 204 No Content
Date: Sun, 01 Jan 2017 00:38:59 GMT
```

B.4.3 Example: create a zone status subscription

In this example, the client issues a request to create a zone status subscription for a zone. The client expects to be notified by the server when the user number of this zone reaches a threshold set in the subscribe request message.

Request

```
POST /exampleAPI/location/v3/subscriptions/zones HTTP/1.1
Content-Type : application/json
Content-Length : nnnn
Accept : application/json
Host : example.com
{"zoneStatusSubscription" : {
    "subscriptionType" : "ZoneStatusSubscription",
"clientCorrelator" : "0123",
    "callbackReference" : "http ://clientApp.example.com/location_notifications/123456",
    "zoneId": "zone01",
    "upperNumberOfUsersZoneThreshold": 1000,
    \verb"lowerNumberOfUsersZoneThreshold": 10
}}
Response
HTTP/1.1 201 Created
Content-Type : application/json
Location : http://example.com/exampleAPI/location/v3/subscriptions/zones/subscription123
Content-Length: nnnn
Date: Sun, 01 Jan 2017 00:38:59 GMT
{"zoneStatusSubscription": {
    "subscriptionType": "ZoneStatusSubscription",
    "clientCorrelator": "0123",
    "_links": {
    "self": "http://example.com/exampleAPI/location/v3/subscriptions/zones/subscription123"},
    "callbackReference": "http://clientApp.example.com/location_notifications/123456",
    "zoneId": "zone01"
}}
```

B.4.4 Example: client notification about UE number reaching the threshold

In this example, the client receives a notification about the UE number of the zone reaches the upper threshold that has already been set in the subscription.

```
POST /location_notifications/123456 HTTP/1.1
Content-Type : application/json
Content-Length : nnnn
Accept : application/json
```

```
Host : clientApp.example.com

{"zoneStatusNotification" : {
    "notificationType" : "ZoneStatusNotification",
    "userNumEvent" : "OVER_ZONE_UPPER_THD",
    "zoneId" : "zone01",
    "timeStamp": {
        "seconds": 1483231138,
        "nanoSeconds": 0},
    "_links": {
        "subscription":"http://example.com/exampleAPI/location/v3/subscriptions/zones/subscription123"
}}}
```

```
HTTP/1.1 204 No Content
Date: Sun, 01 Jan 2017 00:38:59 GMT
```

B.5 Examples for UE Distance Lookup

B.5.1 Example: retrieve distance between two UEs

In this example, the client issues a request to fetch the distance between two UEs identified by their IP addresses.

Request

```
GET /exampleAPI/location/v3/queries/distance?address=acr%3A10.0.0.1&address=acr%3A10.0.0.2 HTTP/1.1
Content-Type: application/json
Content-Length: nnnn
Accept: application/json
Host: example.com

Response

HTTP/1.1 201 Created
Date: Sun, 01 Jan 2020 00:38:59 GMT
Content-Type: application/json
Content-Length: nnnn
{"terminalDistance": {
    "distance": 1000
}
```

B.6 Examples for UE Distance Subscribe

B.6.1 Example: create a UE Distance event subscription

In this example, the client issues a request to create UE distance event subscription. The subscription is meant to receive a notification about the "AllWithinDistance" distance event, i.e. when all monitored UEs are within a specified distance.

```
POST /exampleAPI/location/v3/subscriptions/distance HTTP/1.1
Content-Type: application/json
Content-Length: nnnn
Accept: application/json
Host: example.com

{"userDistanceSubscription": {
    "subscriptionType": "UserDistanceSubscription",
    "clientCorrelator": "0123",
    "callbackReference": "http://clientApp.example.com/location_notifications/123456",
    "monitoredAddress": ["acr:10.0.0.1", "acr:10.0.0.2", "acr:10.0.0.3"],
    "distance": 100.0,
    "trackingAccuracy": 10.0,
    "criteria": "AllWithinDistance",
    "checkImmediate": false
```

}}

Response

```
HTTP/1.1 201 Created
Content-Type: application/json
Location: http://example.com/exampleAPI/location/v3/subscriptions/distance/subscription123
Content-Length: nnnn
Date: Sun, 01 Jan 2017 00:38:59 GMT
{ "userDistanceSubscription": {
     "subscriptionType": "UserDistanceSubscription",
    "clientCorrelator": "0123",
    "_links": {
    "self": "http://example.com/exampleAPI/location/v3/subscriptions/distance/subscription123"},
    "callbackReference": "http://clientApp.example.com/location_notifications/123456", "monitoredAddress": ["acr:10.0.0.1", "acr:10.0.0.2", "acr:10.0.0.3"],
    "distance": 100.0,
     "trackingAccuracy": 10.0,
     "criteria": "AllWithinDistance",
     "checkImmediate": false
}}
```

B.6.2 Example: client notification about all monitored devices within the specified distance

In this example, the client receives a notification about all monitored UEs are within the specified distance. The notification relates to the "AllWithinDistance" user event.

```
POST /location_notifications/123456 HTTP/1.1
Content-Type: application/json
Content-Length: nnnn
Accept: application/json
Host: clientApp.example.com
{"userDistanceNotification": {
    "notificationType": "UserDistanceNotification",
    "monitoredUsers": {
     "user": [
        {
                  "address": "acr:10.0.0.1",
                  "zoneId": "zone01",
"timeStamp": {
    "seconds": 1483231138,
                     "nanoSeconds": 0
                  "locationInfo": {
                     "latitude": 80.123,
                     "longitude": 70.123,
                     "altitude": 10.0,
                      "accuracy": 10
                  "address": "acr:10.0.0.2",
                  "zoneId": "zone01",
"timeStamp": {
    "seconds": 1483231138,
                     "nanoSeconds": 0
                  "locationInfo":
                     "latitude": 81.372,
                     "longitude": 71.463,
                     "altitude": 10.0,
                     "accuracy": 10
             },
{
                  "address": "acr:10.0.0.3",
```

```
HTTP/1.1 204 No Content
Date: Sun, 01 Jan 2017 00:38:59 GMT
```

B.7 Examples for UE Area Subscribe

B.7.1 Example: Create a UE Area subscription

In this example, the client issues a request to create a UE Area subscription for a certain user identified by its IP address. The client expects to receive a notification when the requested UE enters the specified circle.

Request

```
POST /exampleAPI/location/v3/subscriptions/area HTTP/1.1
Content-Type: application/json
Content-Length: nnnn
Accept: application/json
Host: example.com
{"userAreaSubscription": {
    "subscriptionType": "UserAreaSubscription",
    "clientCorrelator": "0123",
    "callbackReference": "http://clientApp.example.com/location_notifications/123456",
    "addressList": ["acr:10.0.0.1"],
    "trackingAccuracy": 10.0,
    "locationEventCriteria": ["ENTERING_AREA_EVENT"],
    "areaDefine": {
        "shape": 1,
        "points": [{
            "latitude": -80.86302,
            "longitude": 41.277306
        }],
        radius": 500
}}
```

Response

```
HTTP/1.1 201 Created
Content-Type : application/json
Location : http://example.com/exampleAPI/location/v3/subscriptions/area/subscription123
Content-Length: nnnn

Date: Sun, 01 Jan 2017 00:38:59 GMT
{"userAreaSubscription": {
    "subscriptionType": "UserAreaSubscription",
    "clientCorrelator": "0123",
    "callbackReference": "http://clientApp.example.com/location_notifications/123456",
    "addressList": ["acr:10.0.0.1"],
    "trackingAccuracy": 10.0,
    "locationEventCriteria": ["ENTERING_AREA_EVENT"],
```

```
"areaDefine": {
    "shape": 1,
    "points": [{
        "latitude": -80.86302,
        "longitude": 41.277306
    }],
    "radius": 500
},
"_links": {
        Self: "http://example.com/exampleAPI/location/v3/subscriptions/area/subscription123"
}
}
```

B.7.2 Example: Client notification about UE Area change

In this example, the client receives a notification of the location of the requested UE, identified by its IP address.

Request

```
POST /location_notifications/123456 HTTP/1.1
Content-Type : application/json
Content-Length: nnnn
Accept: application/json
Host: clientApp.example.com

{"userAreaNotification": {
    "notificationType": "UserAreaNotification",
    "addressList": ["acr:10.0.0.1"],
    "userLocationEvent": "ENTERING_AREA_EVENT",
    "_links": {
        Self: "http://example.com/exampleAPI/location/v3/subscriptions/area/subscription123"
    }
}}
```

Response

```
HTTP/1.1 204 No Content
Date: Sun, 01 Jan 2017 00:38:59 GMT
```

History

Document history				
V1.1.1	July 2017	Publication		
V2.1.1	September 2019	Publication		
V2.2.1	January 2022	Publication		
V3.1.1	January 2023	Publication		
V3.2.1	November 2024	Publication		